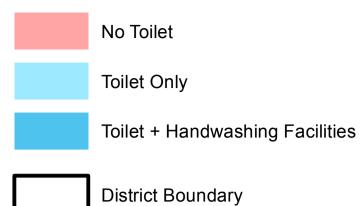
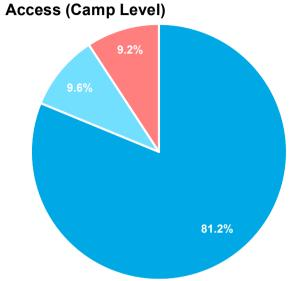


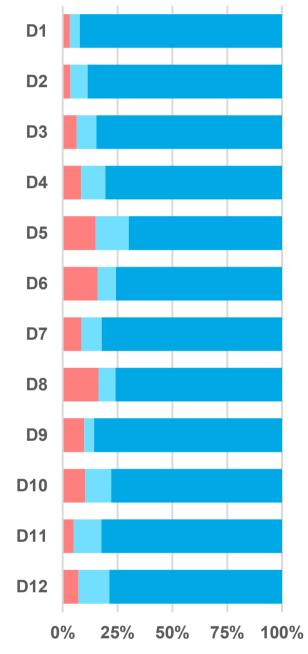
Household WASH Facility



Private Household WASH Facilities



Private Household WASH Facilities Access (District Level)



Data Sources: Population Data - UNICEF / REACH Camp Boundaries - UNHCR

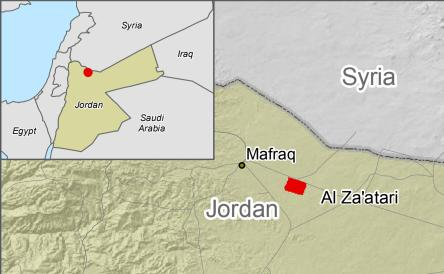
Satellite Acquisition Date: 12/10/2015 by Pleiades - Copyright CNES 2015 - Distribution Astrium Services / Spot Image

Provided by: UNOSAT

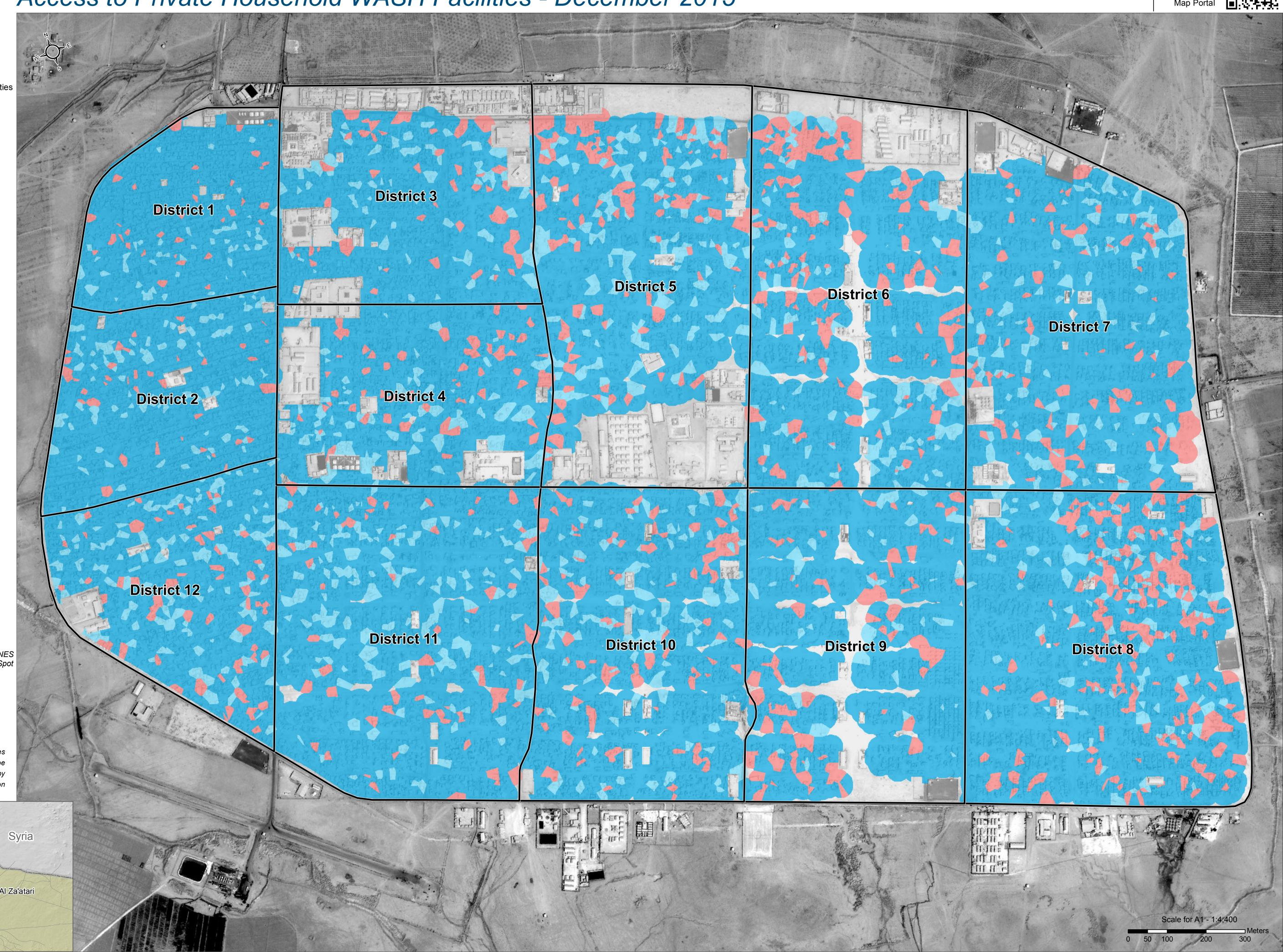
Projection: WGS 1984 UTM Zone 37N

File: REACH_JOR_Map_Zaatari_MOV_ Private_WASH_Dec2015_A1

Note: Data, designations and boundaries contained on this map are not warranted to be error-free and do not imply acceptance by partners, associates or donors mentioned on this map.



JORDAN - Al Za'atari Refugee Camp Access to Private Household WASH Facilities - December 2015



For Humanitarian Purposes Only Production Date: 14 Jan. 2016

For more information scan to visit the Open Street Map Portal

