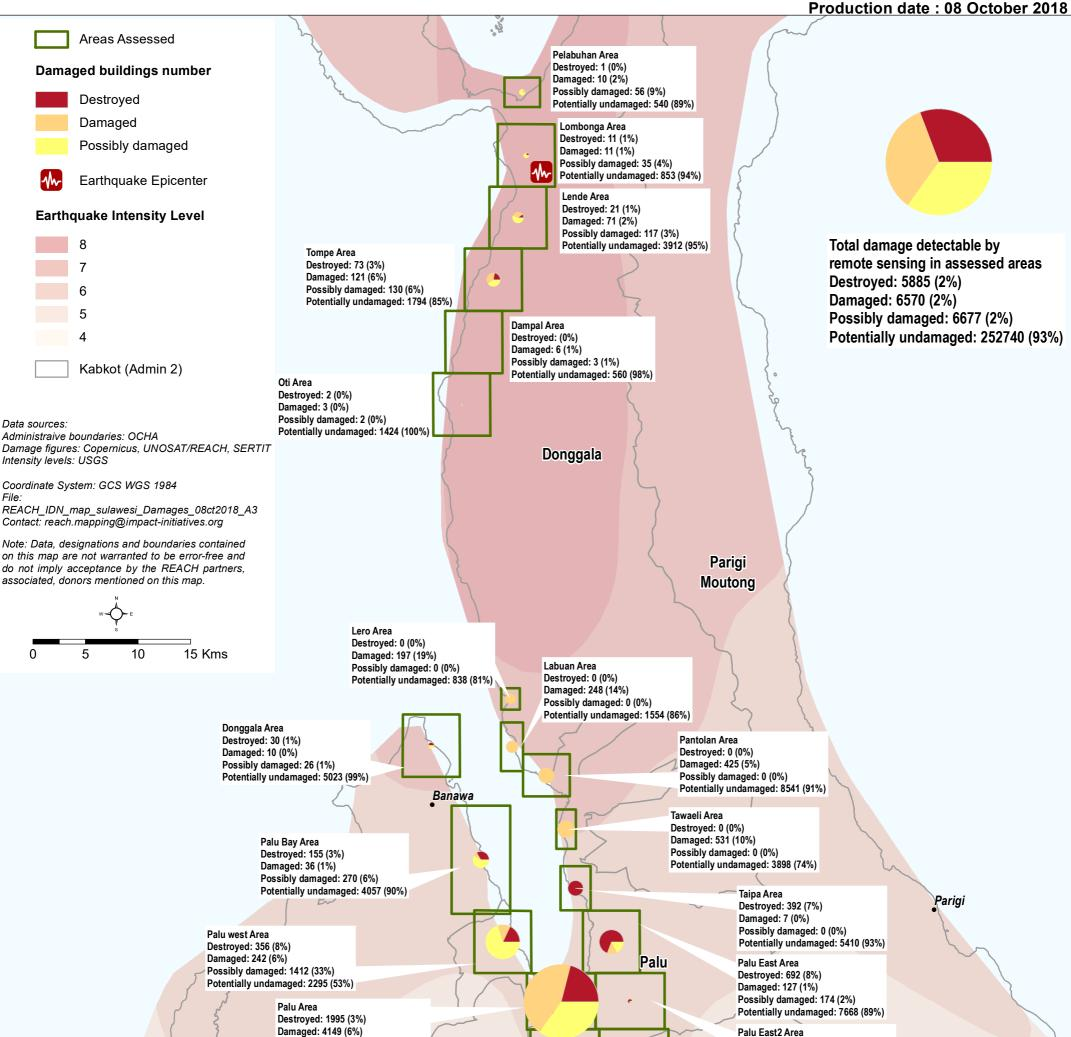


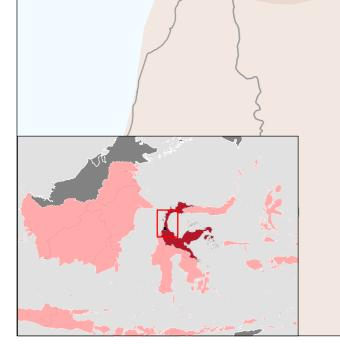
File:

0

## **INDONESIA - Sulawesi Province - Sulawesi earthquake - September 2018** Damaged buildings identified in key tsunami and landslide areas through remote sensing as of 6 October 2018 For humanitarian purposes only



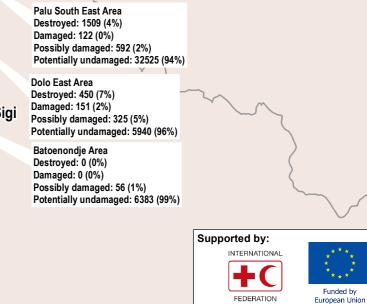
Palu East2 Area Destroyed: 24 (0%) Damaged: 7 (0%) Possibly damaged: 3 (0%) Potentially undamaged: 17663 (100%)



Possibly damaged: 3313 (5%) Potentially undamaged: 62164 (87%)

> Palu South Area Sigi-Biromar<mark>u</mark> Destroyed: 26 (0%) Damaged: 21 (0%) Possibly damaged: 10 (0%) Potentially undamaged: 64385 (100%) Dolo Area Destroyed: 3 (0%) Damaged: 75 (1%) Possibly damaged: 146 (3%) Sigi Potentially undamaged: 4889 (84%) Sibawi Area Destroyed: 144 (2%) Damaged: 0 (0%) C Possibly damaged: 5 (0%) Potentially undamaged: 5940 (98%) Pakuli Area Destroyed: 1 (0%) Damaged: (0%) Possibly damaged: 2 (0%)

Potentially undamaged: 4484 (100%)





Humanitarian Aid