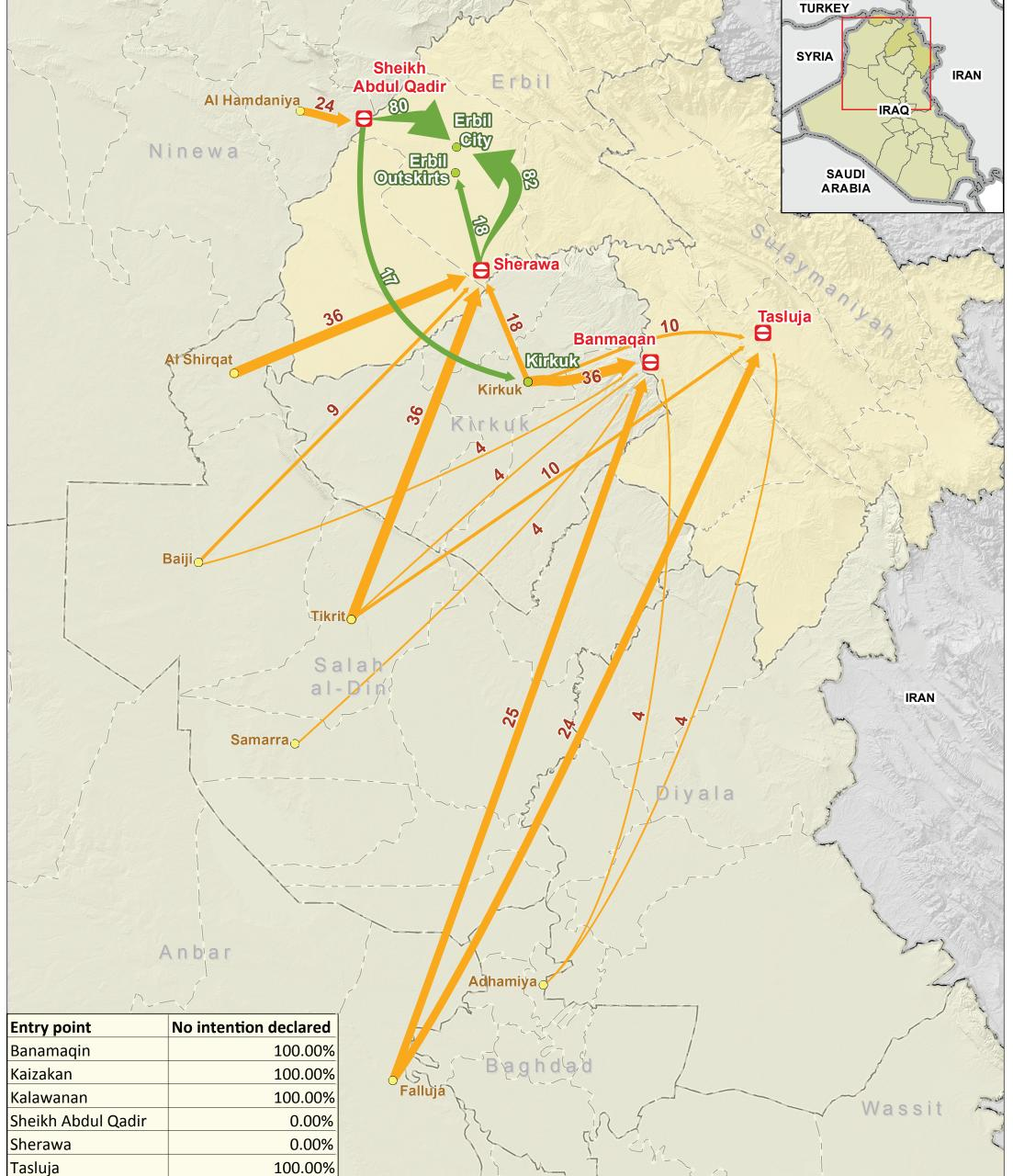


IRAQ - Kurdistan Region of Iraq

Area of Origin and intentions of IDPs interviewed at entry points to KRI 19 to 23 October 2014



| Entry point | No intention declared |
|--------------------|-----------------------|
| Banamaqin | 100.00% |
| Kaizakan | 100.00% |
| Kalawanan | 100.00% |
| Sheikh Abdul Qadir | 0.00% |
| Sherawa | 0.00% |
| Tasluja | 100.00% |

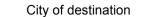


ี่ผื

City of origin

% of Households arriving at Entry Point from District of Origin (% by Entry Point)

NOTE: Only % more than 3 has been represented on this map.

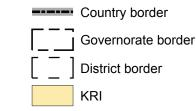


Entry point

0

Θ

% of Households at Entry Point going to this Destination if Known (% by Entry Point)



Note: Data, designations and boundaries contained on this map are not warranted to be error-free and do not imply acceptance by the REACH partners, associates or donors mentioned on this map.

Data source: Assessment - REACH Initiative Administrative boundaries: GADM/OCHA/HIC 2011 Projection: WGS 1984 UTM Zone 38N Contact: iraq@reach-initiative.org File: IRQ_MOV_DisplEntryPoint_Sept19To23_A3_4Nov2014

