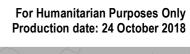
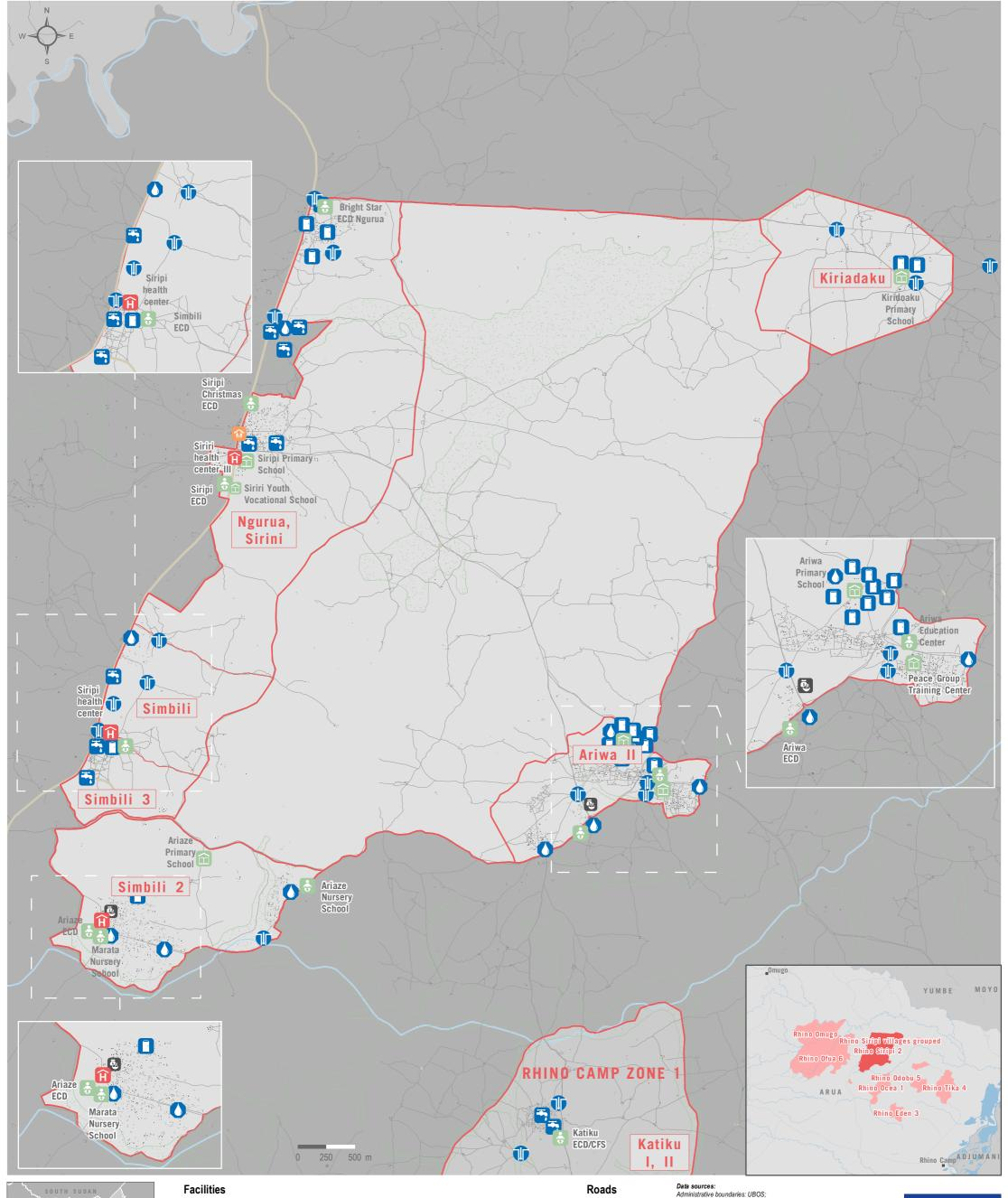
## **FACILITIES MAP - Rhino Camp Settlement - Zone 2 - Arua - Uganda**







School





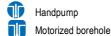










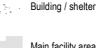








Wetland



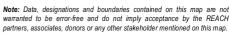


Refugee settlement



Main road Other road

Natural features: © OpenStreetMap contributors, UNHCR;
Roads: © OpenStreetMap contributors; UNHCR;
Settlement boundaries and infrastructures: © OpenStreetMap contributors, REACH Initiative, UNHCR; Coordinate System: WGS 1984 UTM Zone 36N Projection: Transverse Mercator



File: REACH\_UGA\_Map\_Rhino Camp\_Zone 2 Facilities\_24OCT2018\_A3 Contact: uganda@reach-initiative.org

Funded by



European Union

Civil Protection and

