

Quarterly profile - Ajuong Thok camp Northern Unity, South Sudan February - April 2018

Camp management: Manager/Focal point: Franklin Mubezi Email: Registration actor:

cm.unity@drc-ssudan.org **UNHCR**

Summary

This profile provides a quarterly overview of the humanitarian situation in Ajuong Thok camp, including general infrastructure, WASH infrastructure and water access. Information on camp overview and demographics was provided by UNHCR while NGOs provided information on services. REACH collected GPS data points between 1 and 28 February, 2018 to create the maps. A profile for Pamir accompanies

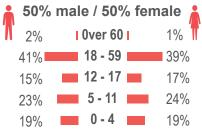
Camp overview¹

of individuals: 40,602 # of households: 9,387 **Date opened:** 30/03/2013

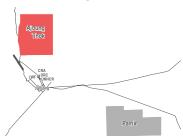
Ongoing extension: yes

Planned capacity: 55,000

Demographics²



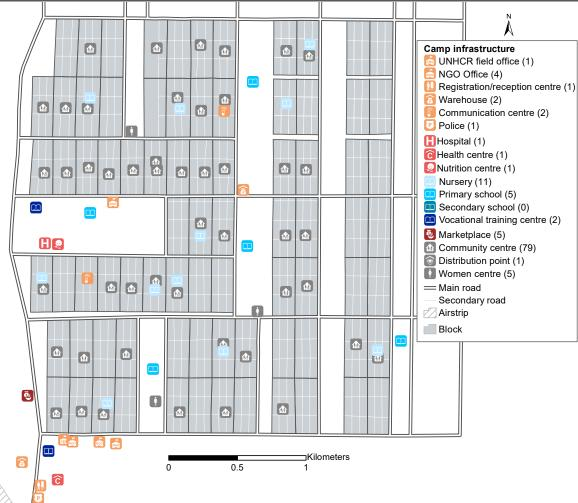
Location map



Ajuong Thok general infrastructure



Who is doing what?						
SECTOR	AGENCY					
CCCM	DRC					
Health	AHA					
Education	LWF					
WASH	SP					
Shelter	DRC					
Protection	IRC					
FSL	DRC					
Food Assistance	SP					
ERD	IRC					
Media	Internews					
Logistics	AAHI					
Information Management	REACH					

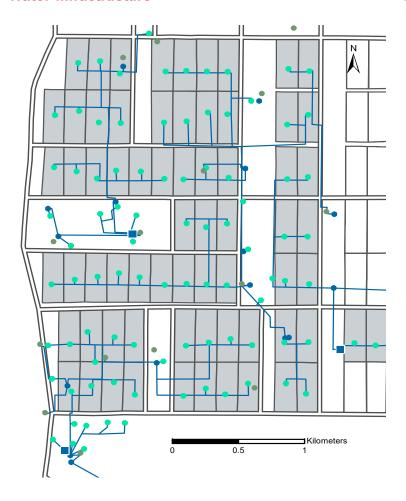


Monthly feature of services

Structure	Run by	Main activities	Beneficiaries
Women and Girls Wellness Centre	IRC	Case management and psychosocial support, adolescent girls learning sessions and GBV community outreach activities	Women and girls, including SGBV survivors, vulnerable women and adolescent girls
Child Friendly Space	LWF	Early Development Centre services, pre-school education, child friendly spaces, youth recreation activities	Children and youth aged 3-17 years
Livelihood Learning Centre	IRC	Trainings for farmers and entrepreneurs, space for community meetings	Youth and adult community members
Program Site	IRC	Feedback and response mechanisms about IRC programs, facilitation of stakeholders reference group meetings, community dialogues	Diverse community members; including women, youth and community leaders
Nutrition Centre	AHA	Distribution of supplementary feeding program (BSFP) and commodities	Children under five and pregnant or lactating women

Camp profile - Ajoung Thok

Water infrastructure



Water access



Water infrastructure description

- Tank (14)
- Tapstand (93)
- Bladder³ (3)
- Water system
- Boreholes (11)

Shelter situated within 200 meters of a tapstand 91%

Shelter situated further than 200 meters from a tapstand 9%

% of shelters situated more than 200 meters from a tapstand per zone

					Zone E			
5%	11%	12%	7%	9%	10%	12%	9%	9%

Shelter analysis: UNOSAT (11/05/2017)

Key acronyms:

CCCM Camp Coordination and Camp Management

CFS Child Friendly Space

ERD Economic Recovery and Development
FSL Food Security and Livelihoods
GPS Global Positioning System

NFI Non-Food Items

SGBV Sexual and Gender-based Violence WASH Water, Sanitation and Hygiene

Footnotes

- 1 Camp overview data provided by UNHCR Jamjang Sub Office
- 2 Demographics data provided by UNHCR Jamjang Sub Office
- 3 Bladder: resistant, flexible, and mobile water container used in the camps to store water



