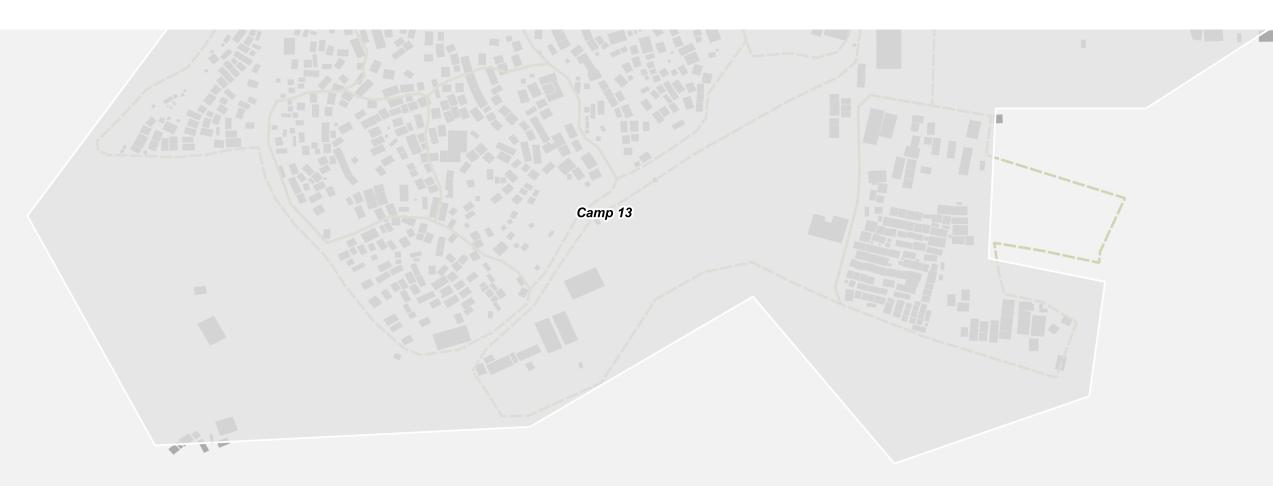
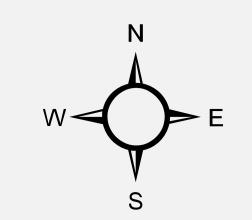
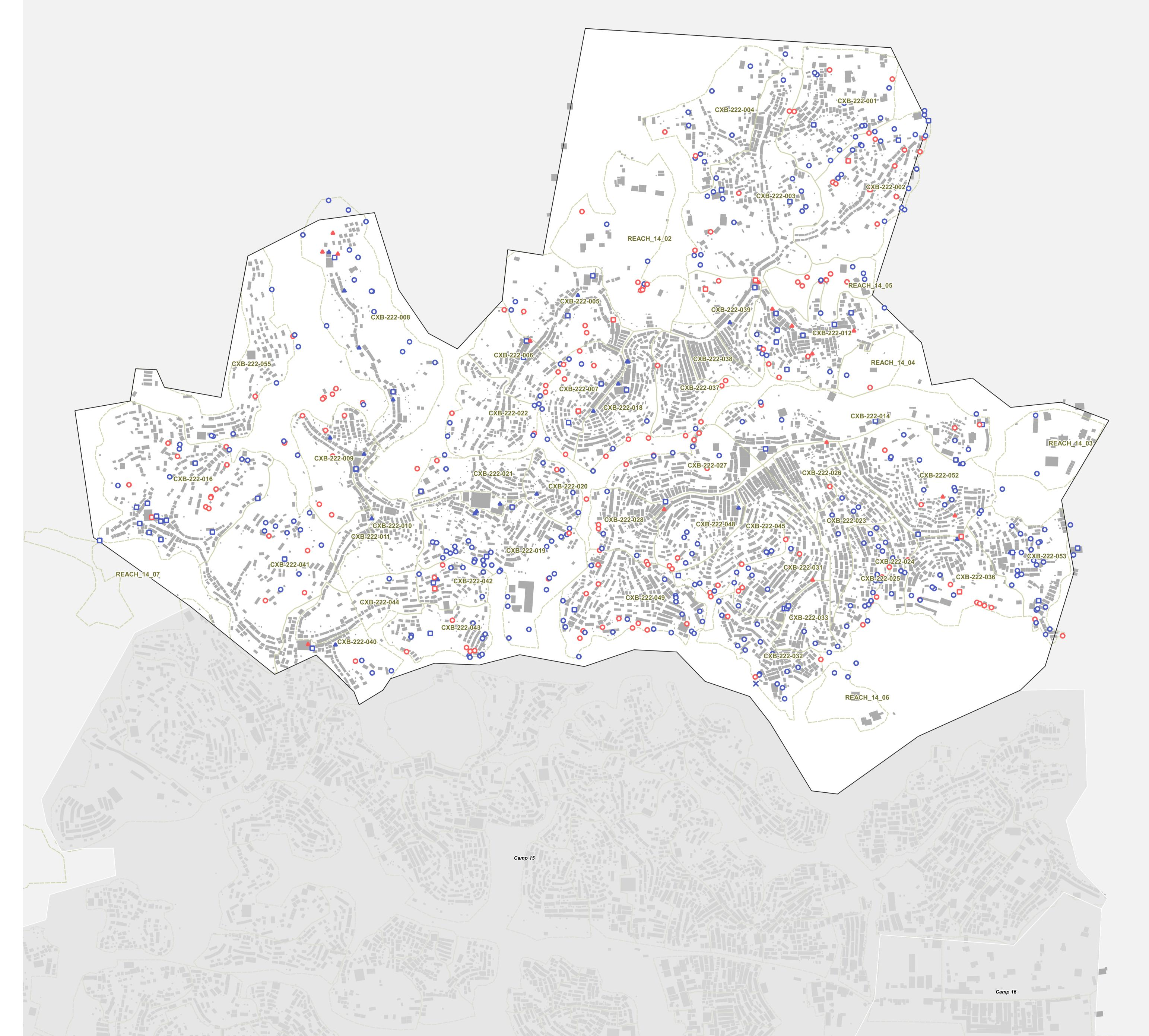
ISCG INTER SECTOR COORDINATION GROUP BANGLADESH - Rohingya Refugee Crisis - Cox's Bazar District Camp 14 - Functioning and non functioning water structures - July 2018

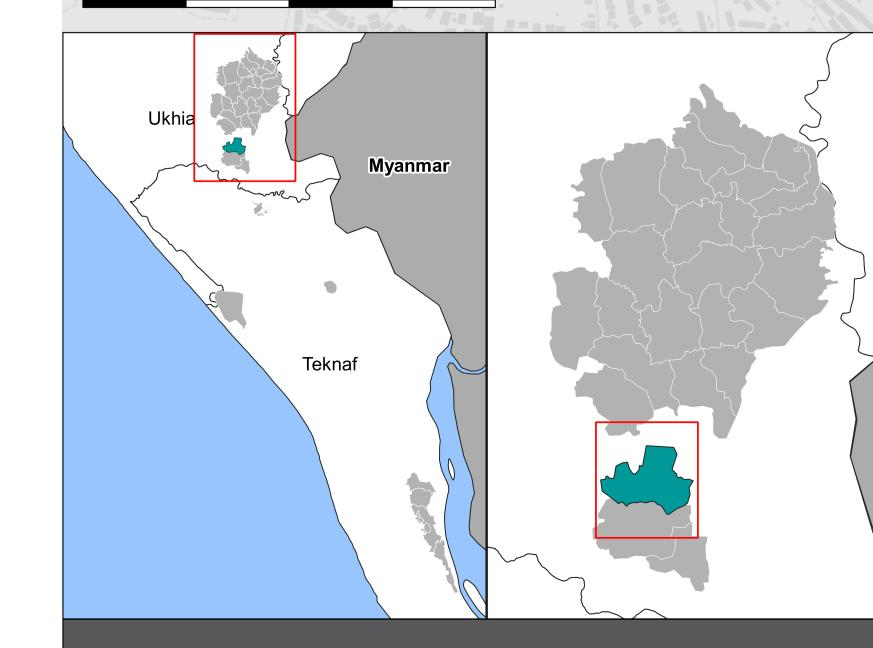
Production date: 06 August 2018







200 m 150 100 50



Functioning

- Tubewells
- Tapstand
- Water Tank
- × Unimproved Water Sources



- Tubewell
- Tapstand
- Water Tank
- Boundaries Camps Mahjee blocks Shelters

In support of the



Data Sources: Camp Infrastructure - REACH Shelter Footprints - OSM Camp / Majhee / Admin Boundaries - ISCG / IOM / OCHA

Coordinate System: WGS 1984 UTM Zone 46N Projection: Transverse Mercator Contact: reach.mapping@impact-initiatives.org

Note: Data, designations and boundaries contained on this map are not warranted to be error-free and do not imply acceptance by the REACH partners, associated, donors mentioned on this map.



