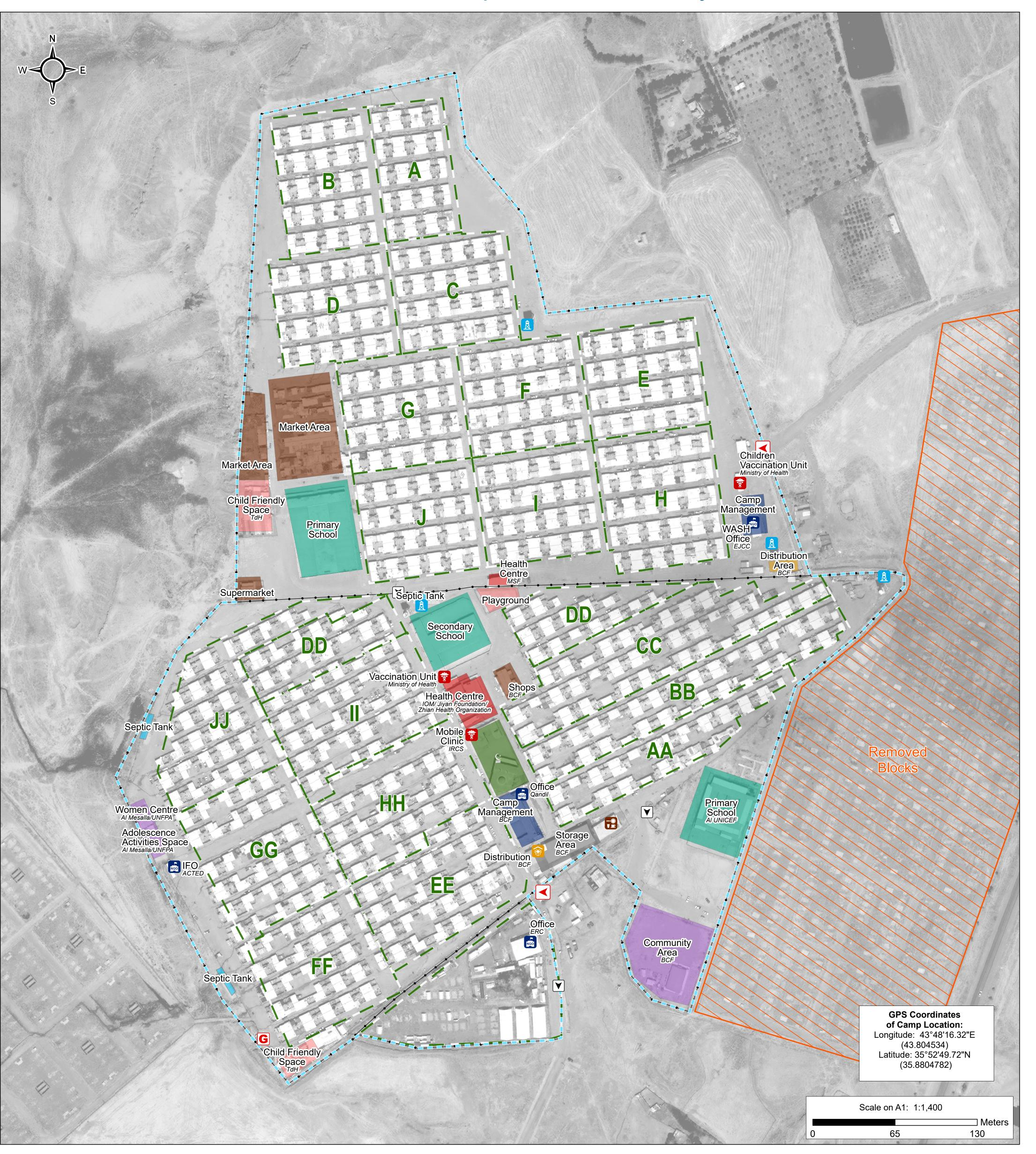


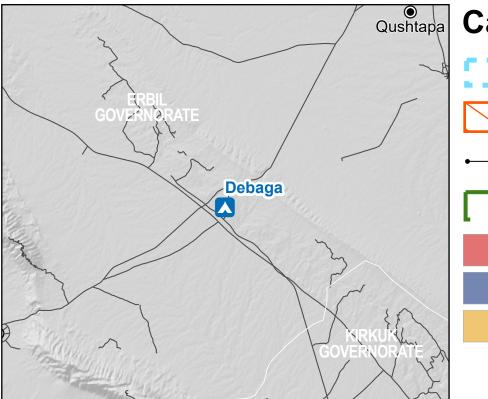
IRAQ - Erbil - Debaga Camp


For Humanitarian Purposes Only Production date: 11 August 2020

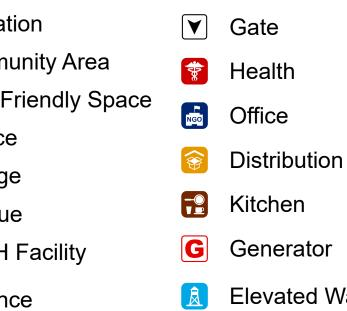
General Infrastructure - Updated 19 February 2020











Thematic Data: 19/02/2020 - REACH Administrative boundaries: GADM, OCHA

Satellite Imagery: WorldView-3 from 08/07/2019 Copyright: ©2019, DigitalGlobe Source: US Department of State, Humanitarian Information Unit, NextView License

Coordinate System: WGS 1984 UTM Zone 38N

Contact: iraq@reach-initiative.org File: REACH_IRQ_Map_IDP_Debaga_11Aug2020

Elevated Water Tank (4) Note: Data, designations and boundaries contained on this map are not warranted to be error-free and do not imply acceptance by the REACH partners, associates, donors mentioned on this map.

