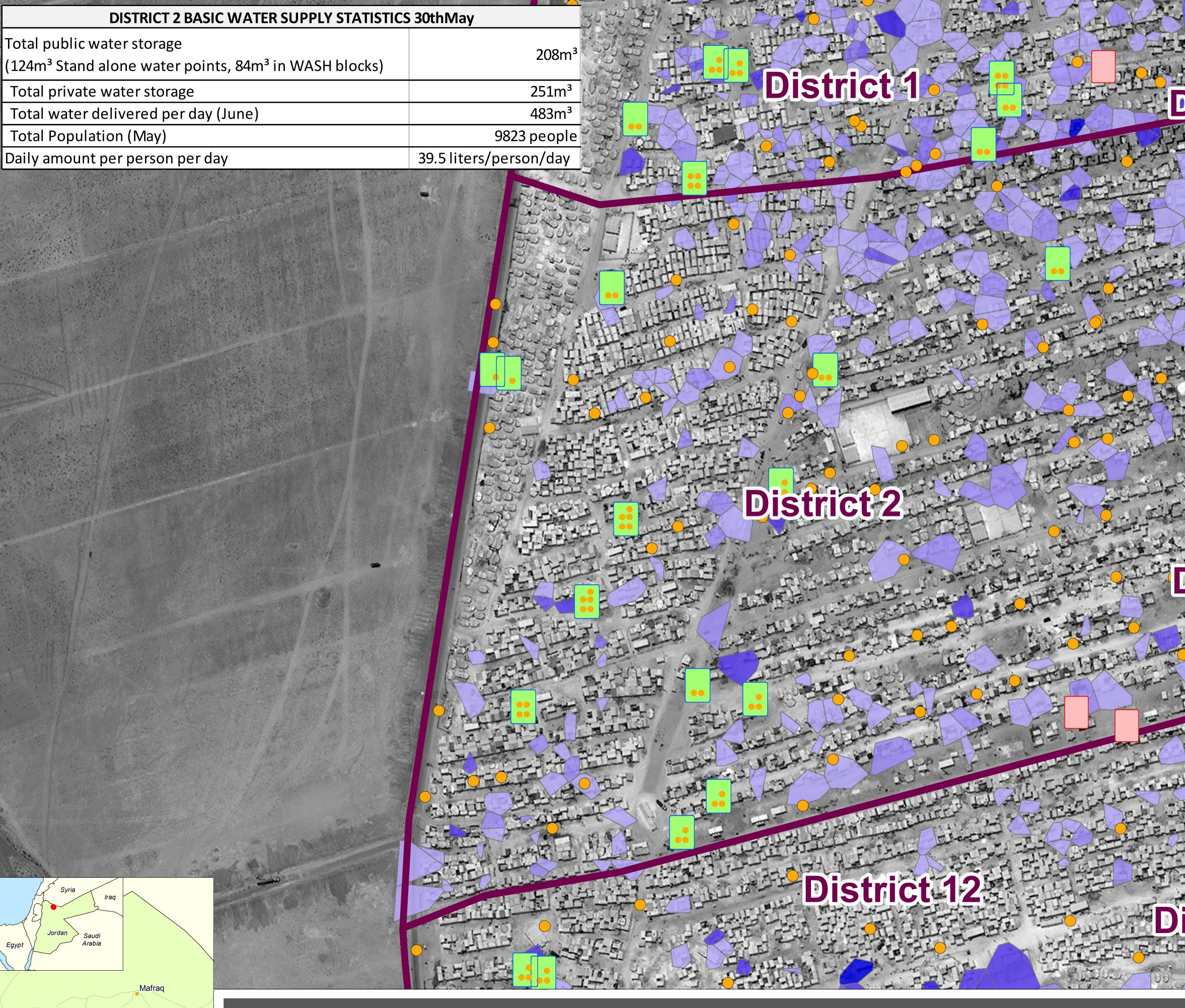
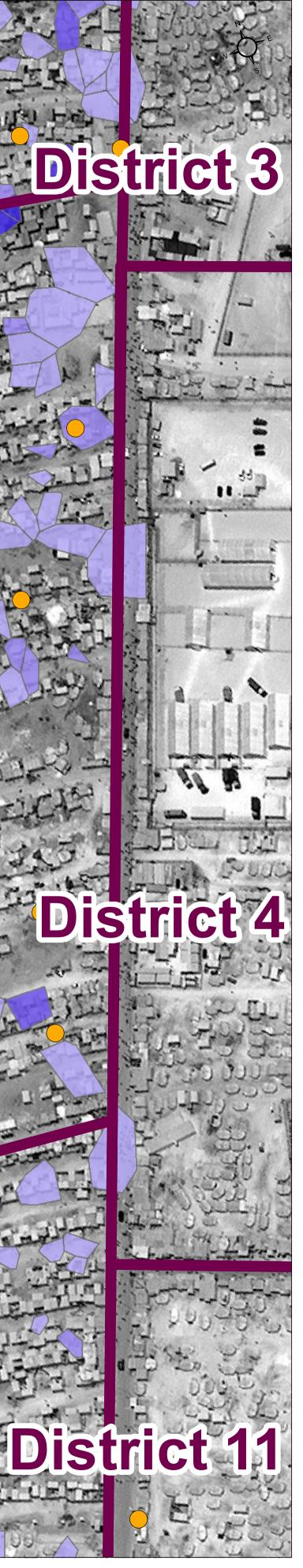
Unicef Public - Private Water Storage Capacity - 07/07/2013

DISTRICT 2 BASIC WATER SUPPLY STATISTICS 30thMay					
Total public water storage (124m ³ Stand alone water points, 84m ³ in WASH blocks)	208m³				
Total private water storage	251m ³				
Total water delivered per day (June)	483m ³				
Total Population (May)	9823 people				
Daily amount per person per day	39.5 liters/person/day				

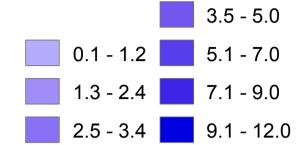
4



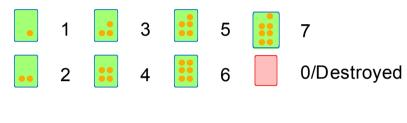
Production Date: 24/07/2013 Draft version - work in progress For Humanitarian Relief Purposes Only



Private water storage m³ Water storage capacity per household



Public water storage m³ Number of water tanks (2m³) per WASH centre



Water Points 2m³

Projection: WGS 1984 UTM Zone 37N Thematic data: ACTED / REACH - last update June 2013 Satellite Imagery: 16/05/2013 by Digitalglobe Contact: reach.mapping@impact-initiatives.org

Note: Data, designations and boundaries contained on this map are not warranted to be error-free and do not imply acceptance by the REACH partners, associates or donors mentioned on this map.

				m
0	25	50	100	150

Public water storage data displayed on this map is from a WASH Camp Sweep conducted by the REACH assessment team from 01 July to 07 July, Private water storage data displayed on this map is from a Camp Sweep conducted by the REACH assessment team from 20 May to 20 May May to 30 May