## WASH Site Profile - Camp 10

Ukhia, Cox's Bazar, Bangladesh (July 2018) GPS Coordinates: 21.1897, 92.1543



This profile provides an overview

of water, sanitation and hygiene

(WASH) infrastructure within Camp

10 in Ukhia, Cox's Bazar. Primary

data for this round was collected

from 29th May to 22nd July 2018.1

Findings should be considered

indicative only. Full camp dataset is

Summary

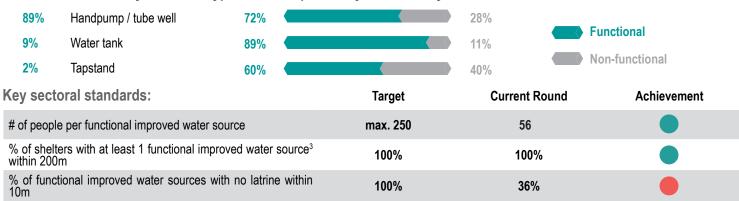
available on HDX.

#### Site Overview **Key WASH Infrastructure** 33,225 # of individuals: # of latrines: 1,328 (% functional and safe<sup>2</sup>): # of households: 7.710 (66%) # of improved water sources:3 815 # of shelters: 7,528 (% functional): (73%) # of individuals 855 # of washrooms: per shelter: 4.4



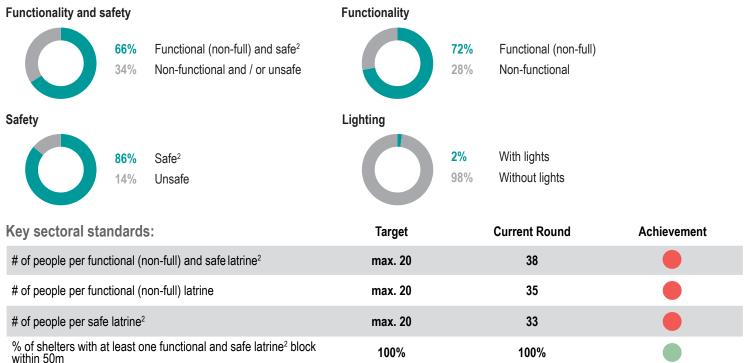
## Water Access

Three most commonly identified types of water points, by functionality:



Sanitation

#### Latrine characteristics:



Targets based on long term WASH Sector Standards / Indicators for the Rohingya response, Sphere Minimum Standards as well as Department of Public Health and Environment (DPHE) Minimum Standards. 
Minimum standard/indicator reached, 
75%-99% minimum standard/indicator reached, 
50-74% minimum standard/ indicator reached, Less than 50% of minimum standard/indicator reached.

1. REACH enumerators conducted a full sweep of all sites and camps (as per boundaries defined by ISCG) and used an Open Data Kit (ODK) form to log all key infrastructure observed during this sweep, with further

details to be logged for WASH infrastructure.

Safe refers to fully covered latrines (i.e. a latrine with four walls, a roof and a lockable door).
 This includes handpumps / tube wells, tapstands and water tanks.



For more information, please contact REACH: bangladesh@reach-initiative.org

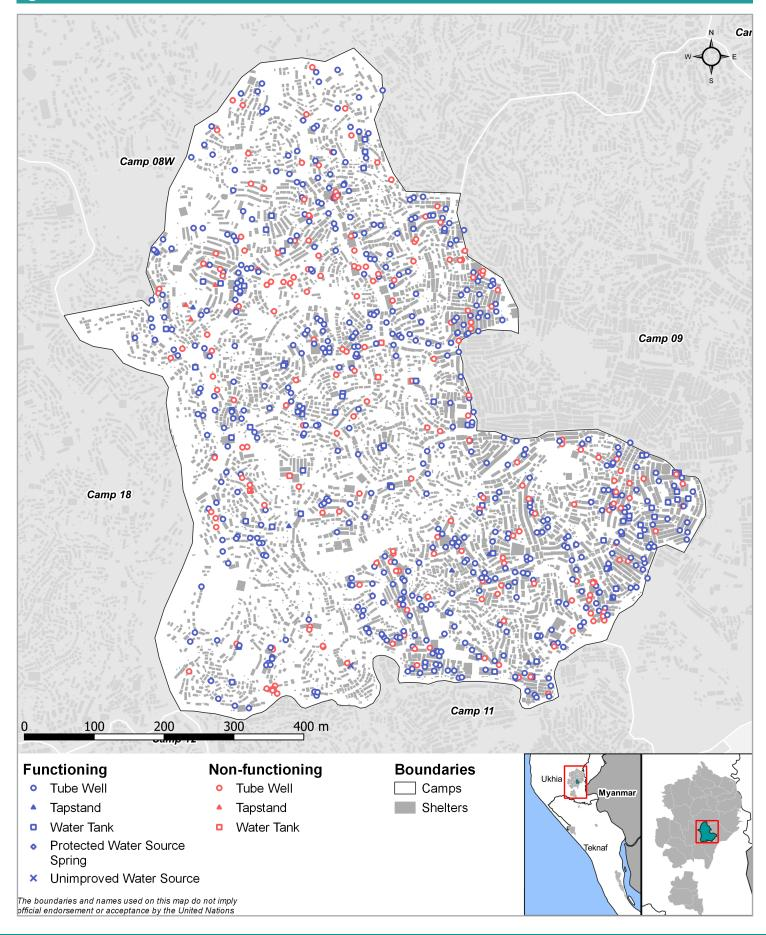


# WASH Site Profile - Camp 10 Ukhia, Cox's Bazar, Bangladesh (July 2018) GPS Coordinates: 21.1897, 92.1543

WASH Sector Cox's Bazar



## Water Access





For more information, please contact REACH: bangladesh@reach-initiative.org

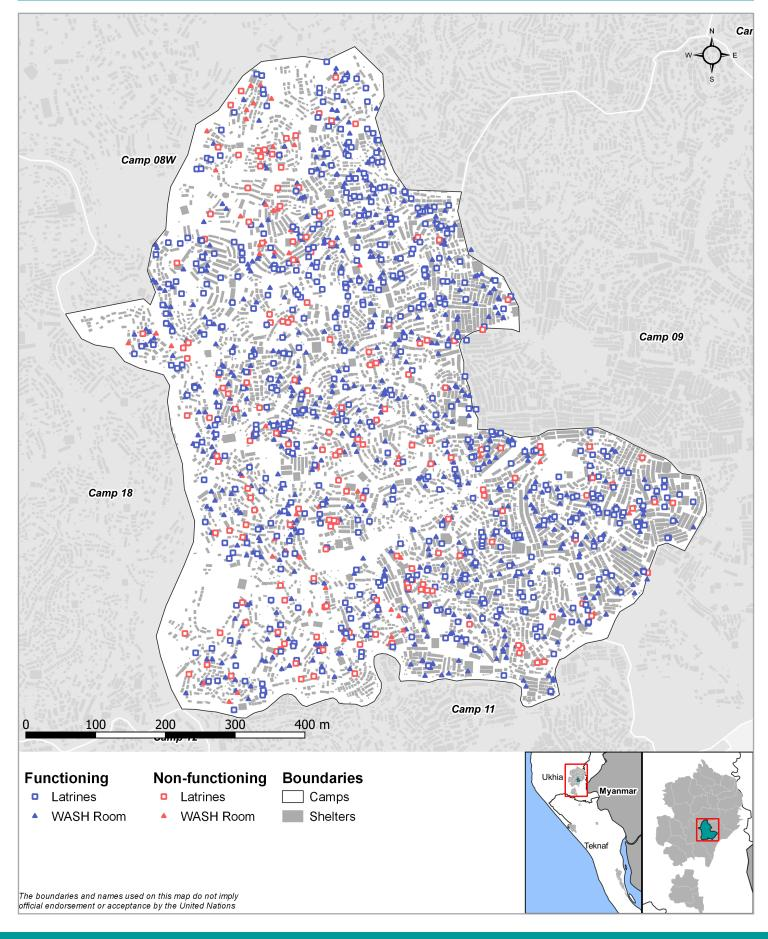
2

## WASH Sector Cox's Bazar

WASH Site Profile - Camp 10 Ukhia, Cox's Bazar, Bangladesh (July 2018) GPS Coordinates: 21.1897, 92.1543



### Sanitation





For more information, please contact REACH: bangladesh@reach-initiative.org

3