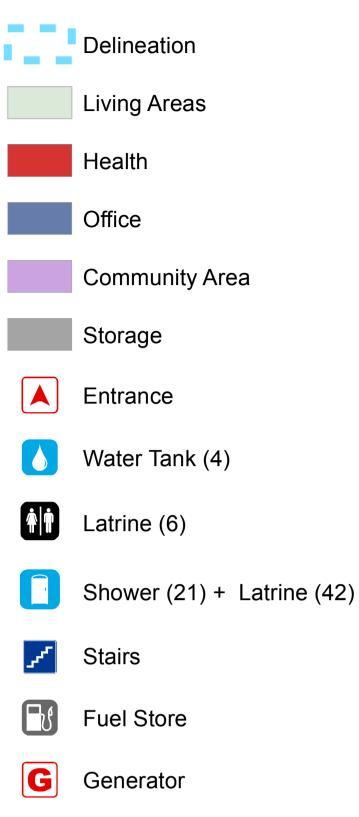
## CAMP COORDINATION

## Infrastructure

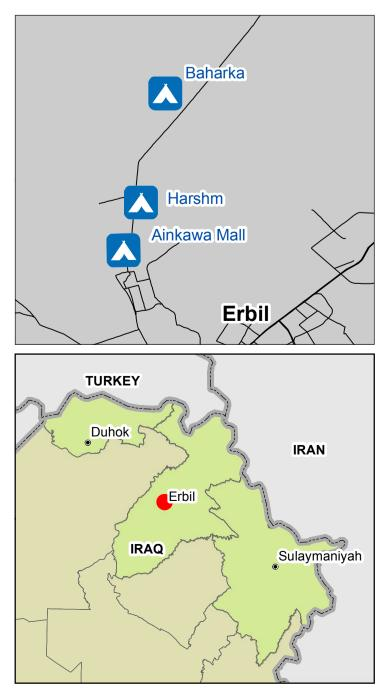


**GPS** Coordinates of Camp Location: Longitude :43° 59' 21.458" E (43.989294 Latitude: 36° 14' 27.891" I (36.241081)

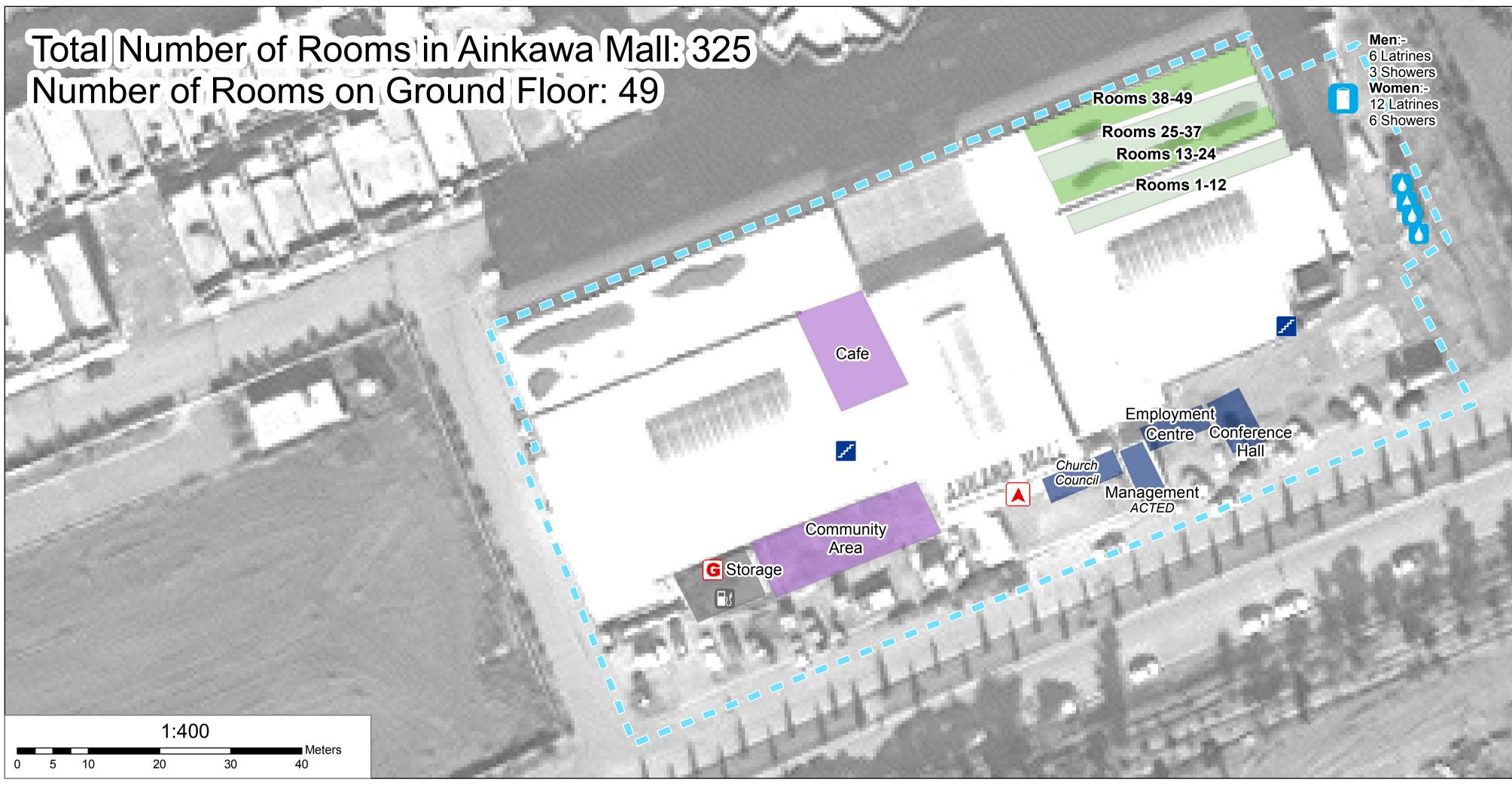
Thematic Data: 13 January 2015 - REACH Administrative boundaries: GADM Background imagery: 14/12/2014 DigitalGlobe Projection: WGS 1984 UTM Zone 38N

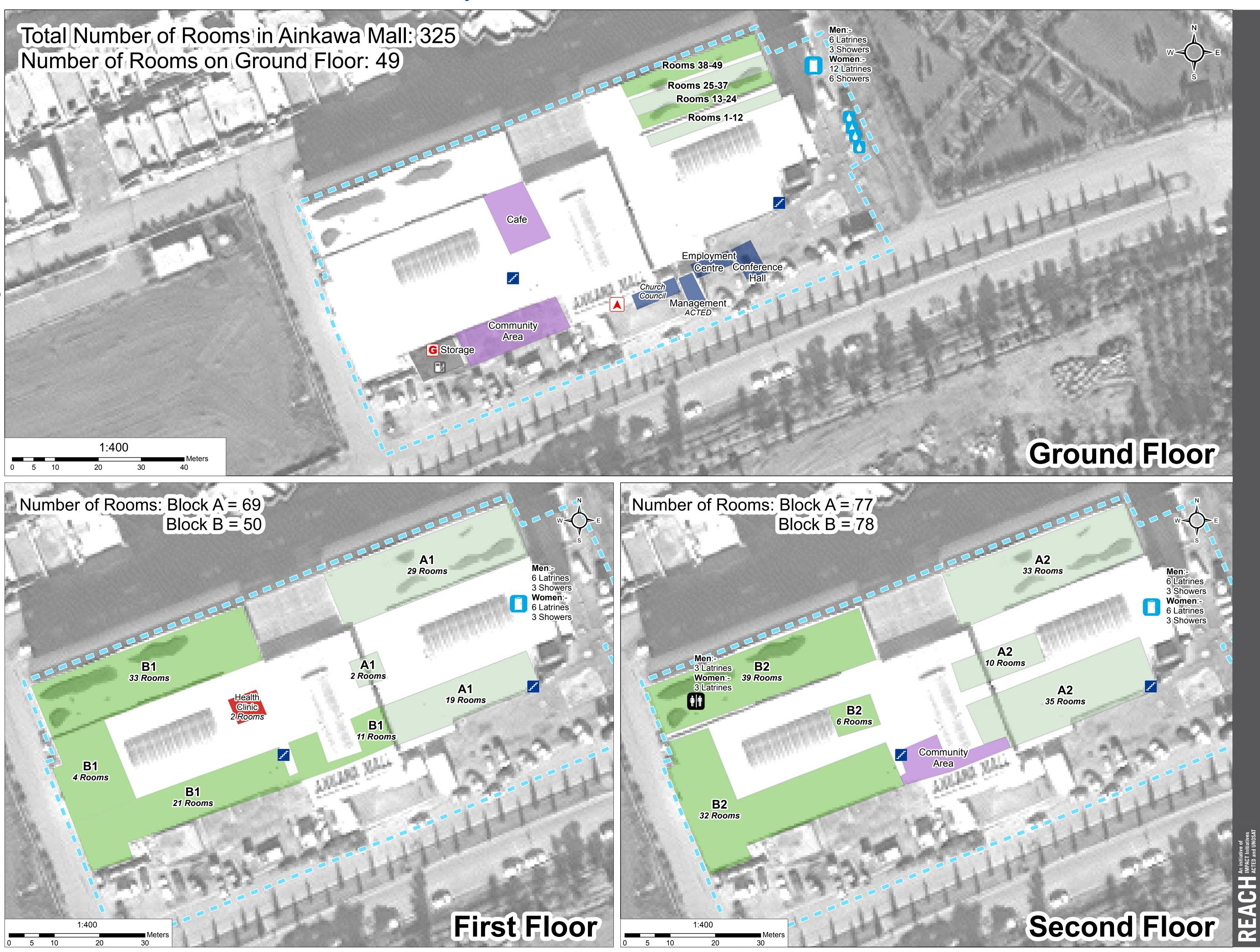
Contact : iraq@reach-initiative.org File: IRQ\_Map\_IDP\_AinkawaMall\_ Overview\_21Jan2014

Note: Data. designations and boundaries contained on this map are not warranted to be error-free and do not imply acceptance by the REACH partners, associates or donors mentioned on this map.



## **IRAQ - Erbil Governorate - Ainkawa Mall** General Infrastructure – 13 January 2015





## For Humanitarian Purposes Only **Production date: 21 January 2015**