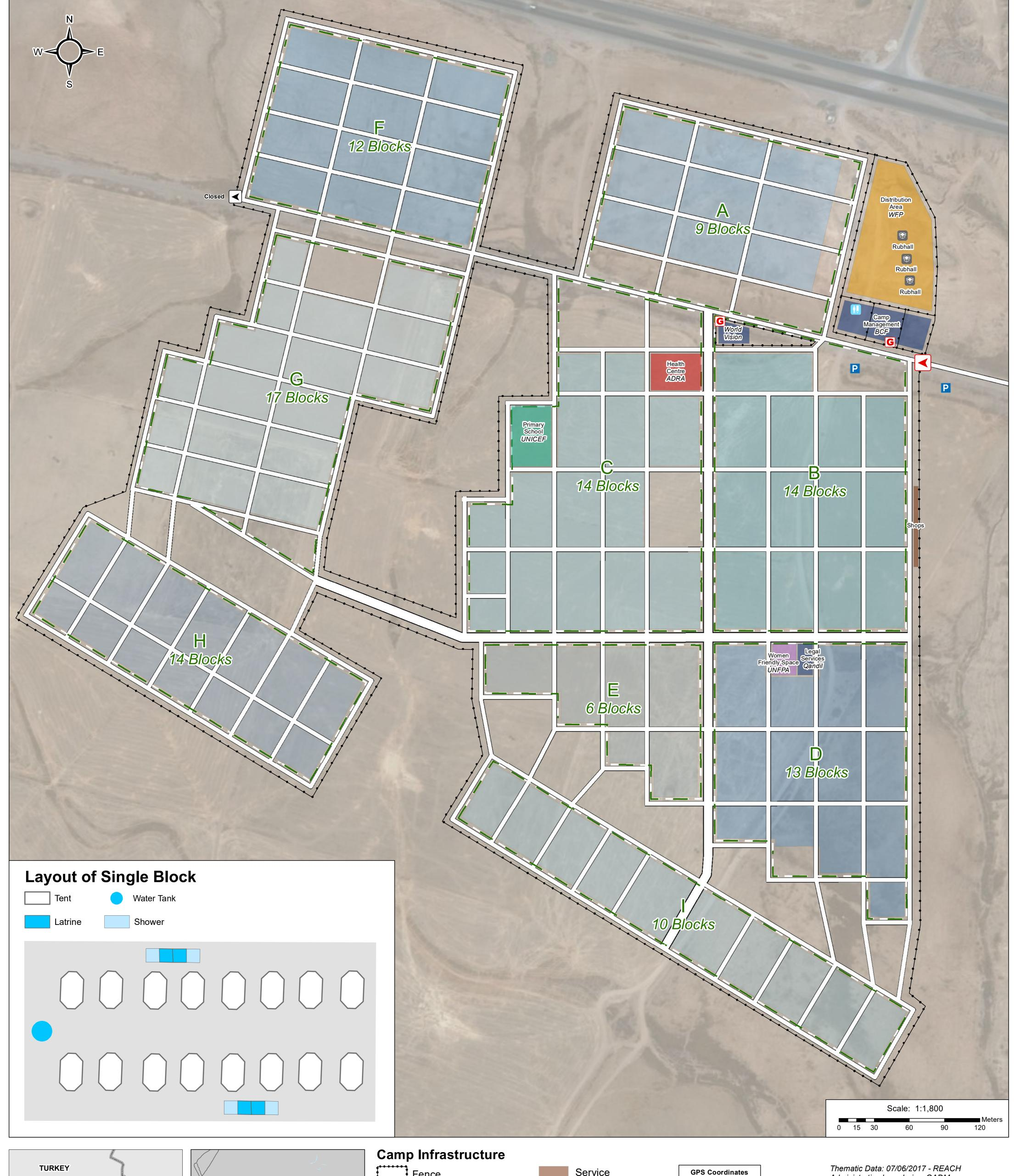
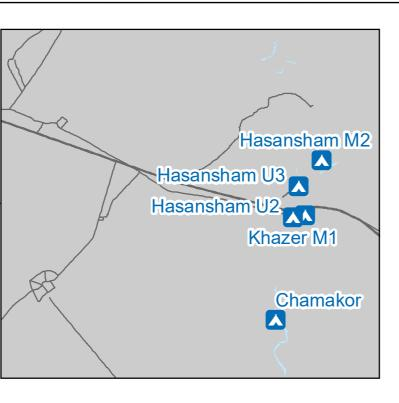
## IRAQ - Hasansham U2 Camp

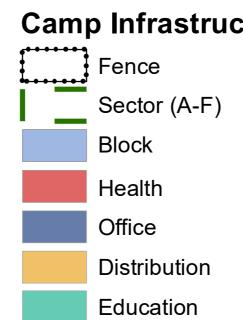
For Humanitarian Purposes Only Production date: 07 June 2017

General Infrastructure - Updated 07 June 2017






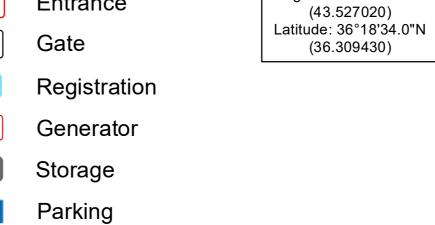




Community Area



Road



of Camp Location: Longitude: 43°31'37.3"E Thematic Data: 07/06/2017 - REACH Administrative boundaries: GADM Background imagery: ESRI, DigitalGlobe - WV02 - 24/06/2010 Projection: WGS 1984 UTM Zone 38N

Contact: iraq@reach-initiative.org
File: IRQ\_Map\_IDP\_HasanshamU2\_07June2017

Note: Data, designations and boundaries contained on this map are not warranted to be error-free and do not imply acceptance by the REACH partners, associated, donors mentioned on this map.