

Borno - Water, Sanitation and Hygiene (WASH)

Assessment of Hard-to-Reach Areas in Northeast Nigeria

Overview

The continuation of conflict in Northeast Nigeria has created a complex humanitarian crisis, rendering sections of Borno state as hard to reach. To address information gaps facing the humanitarian response in Northeast Nigeria and inform humanitarian actors on the demographics of households in hard-to-reach areas of Northeast Nigeria, as well as to identify their needs, access to services and movement intentions, REACH has been conducting a monthly assessment of hard-to-reach areas in Northeast Nigeria since November 2018.

Using its Area of Knowledge (AoK) methodology, REACH remotely monitors the situation in hard-to-

reach areas through monthly multi-sector interviews in accessible Local Government Area (LGA) capitals with the following typology of Key Informants (KIs):

- KIs who are newly arrived internally displaced persons (IDPs) who have left a hard-to-reach settlement in the last 3 months¹
- KIs who have had contact with someone living or having been in a hard-to-reach settlement in the last month (traders, migrants, family members, etc.)¹

Selected KIs are purposively sampled and are interviewed on settlement-wide circumstances in hard-to-reach areas, rather than their individual

experiences. Responses from KIs reporting on the same settlement are then aggregated to the settlement level. The most common response provided by the greatest number of KIs is reported for each settlement. When no most common response could be identified, the response is considered as 'no consensus'. While included in the calculations, the percentage of settlements for which no consensus was reached is not displayed in the results below.

All percentages presented in this factsheet, unless otherwise specified, represent the proportion of settlements assessed within a LGA reporting this specific response. Findings are only reported on

LGAs where at least 5% of all settlements in the respective LGA have been assessed.

The findings presented are indicative of broader trends in assessed settlements in July 2019, and are not statistically generalisable.

Assessment Coverage

2,219 Key Informants interviewed

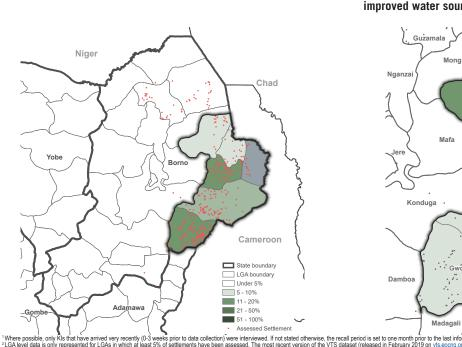
423 Settlements assessed

11 LGAs assessed

6 LGAs with 5% or more coverage²

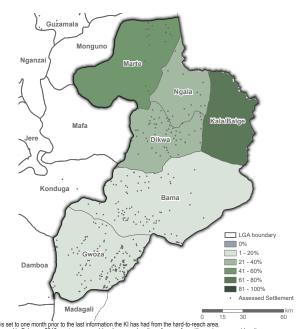
Assessment coverage

Proportion of settlements assessed:



Main water sources

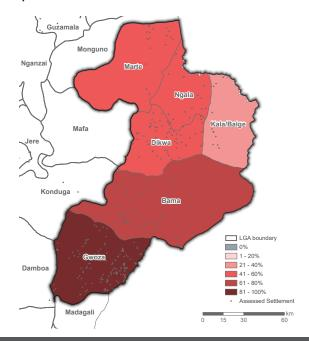
Proportion of assessed settlements reporting having an improved water source as main water source:



ruary 2019 on vts.eocnq.org) has been used as the reference for settlement names and locations.

For more information on this factsheet please contact: REACH reach.nigeria@reach-initiative.org

Proportion of assessed settlements reporting having an unimproved water source as main water source:



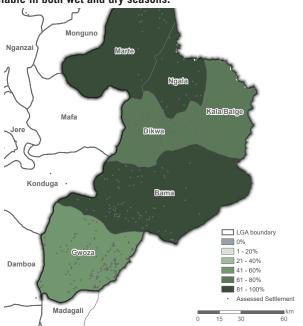


Borno - Water, Sanitation and Hygiene (WASH)

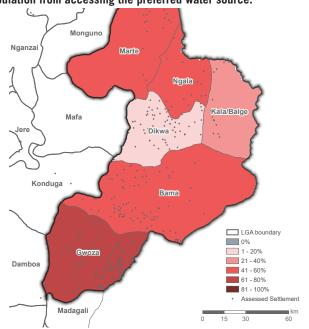
Assessment of Hard-to-Reach Areas in Northeast Nigeria

Access to water

Proportion of assessed settlements reporting that the preferred water source is available in both wet and dry seasons:

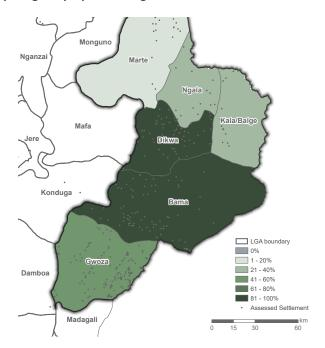


Porportion of assessed settlements reporting that safety concerns prevented at least some of the population from accessing the preferred water source:

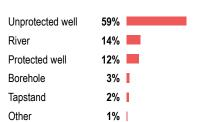


Sanitation and hygiene

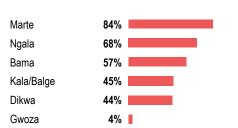
Proportion of assessed settlements reporting that people are using latrines:



Main types of water sources in assessed settlements:



Proportion of assessed settlements reporting that livestock or other animals are using the same water source, or are kept close to it:



Proportion of people who are using latrines reported by assessed settlements where latrines exist (65%):

All	26%
More than half	23%
About half	8%
Less than half	16%
None	2%

Main materials used for handwashing reported by assessed settlements:

Only water	80%	
Ash	8%	
Soap	3%	I
Sand	1%	I
Do not wash hands	1%	1



