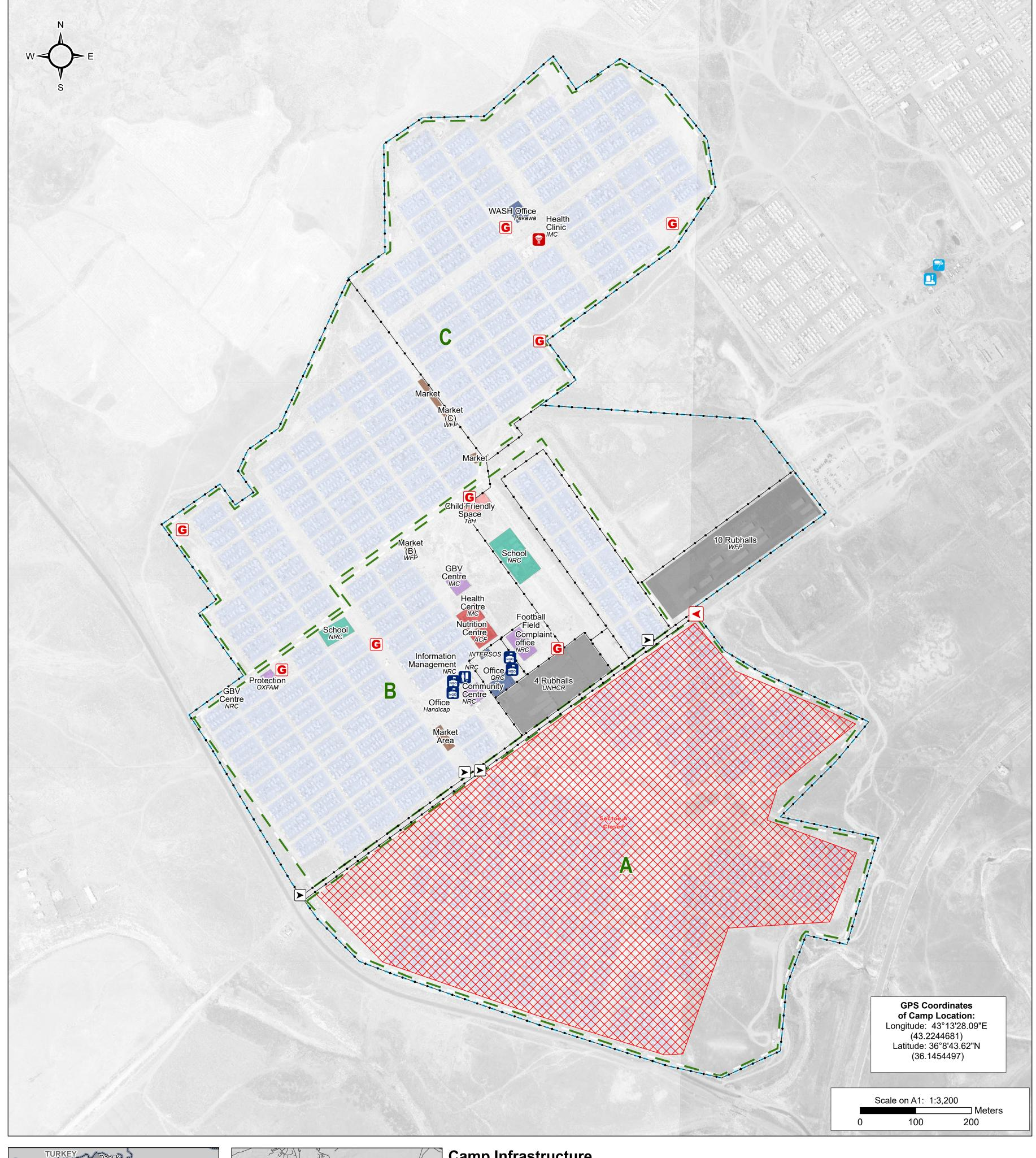
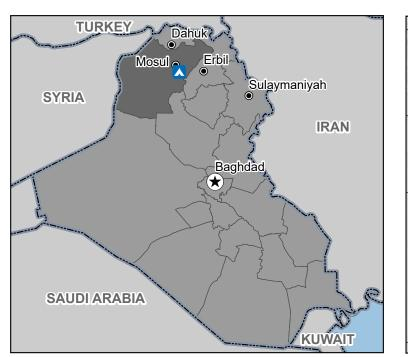
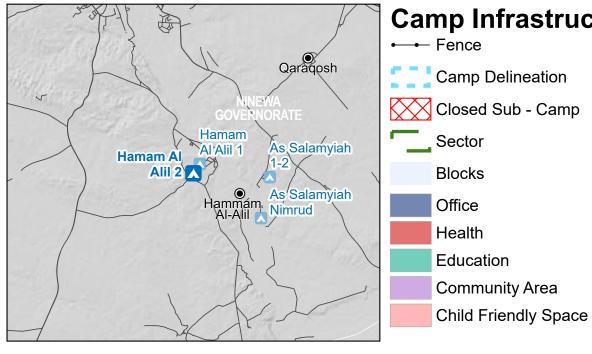
IRAQ - Ninewa - Hamam Al Alil 2 Camp

For Humanitarian Purposes Only **Production date: 12 November 2020**

General Infrastructure - Updated 28-Sep-2020









Entrance Registration **G** Generator Water Truck (1) Water Treatment Plant (1) Thematic Data: 28/09/2020 - REACH Administrative boundaries: GADM, OCHA

Satellite Imagery: WorldView-3 from 28/08/2019 Copyright: ©2019, DigitalGlobe Source: US Department of State, Humanitarian Information Unit, NextView License

Coordinate System: WGS 1984 UTM Zone 38N

Contact: iraq@reach-initiative.org File: REACH_IRQ_Map_IDP_Hamam AI Alil 2_12Nov2020

Note: Data, designations and boundaries contained on this map are not warranted to be error-free and do not imply acceptance by the REACH partners, associates, donors mentioned on this map.

