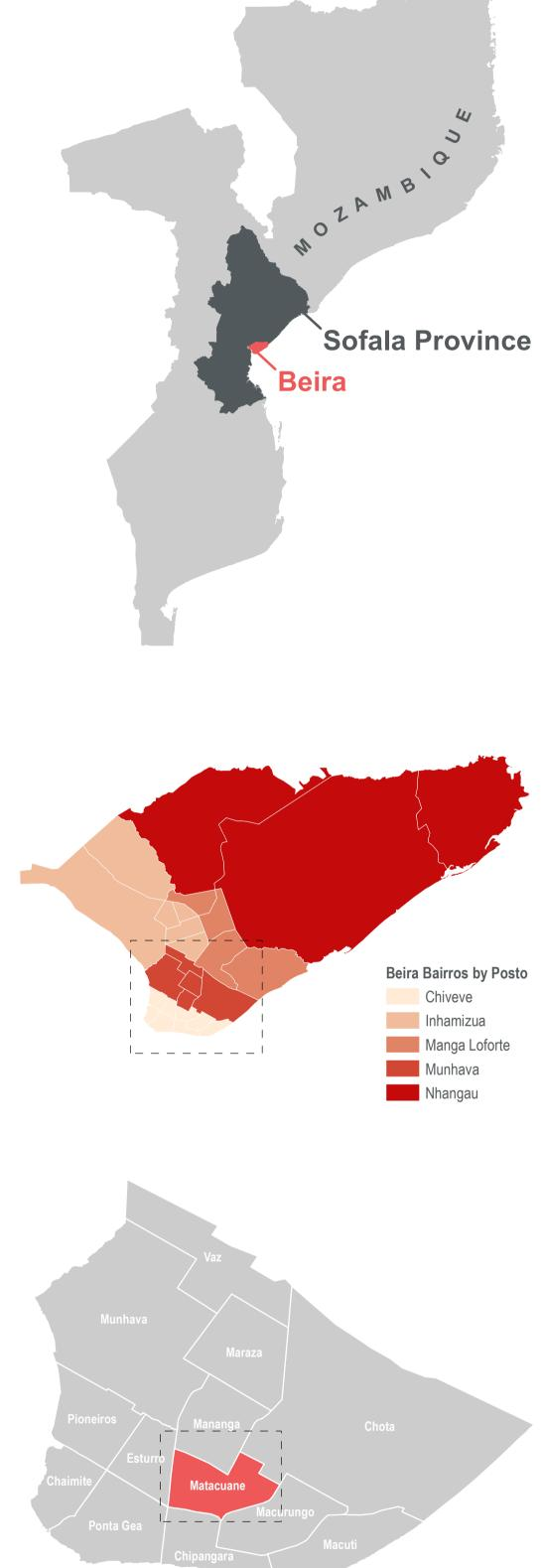
## MOZAMBIQUE - Beira City Matacuane - Unimproved Water Sources - As of 17 April 2019

For Humanitarian Purposes Only Production date: 25 April 2019






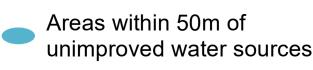
Data sources: Water Infrastructure - REACH Beira Bairros - INGC Administrative Boundaries (0-3)

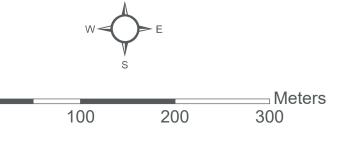
Administrative Boundaries (0-3) - OCHA Satellite Imagery: WorldView-2 from 26 March 2019 Copyright: ©DigitalGlobe 2019

Source: US Dept of State Humanitarian Information Unit, NextView License



- - · Bairros





Coordinate System:GCS WGS 1984
File: MOZ\_Map\_CycloneIda\_WaterAnalysis\_Matacuane\_25APR2019
Contact: reach.mapping@impact-initiatives.org

Note: Data, designations and boundaries contained on this map are not warranted to be error-free and do not imply acceptance by the REACH partners, associated, donors mentioned on this map.

