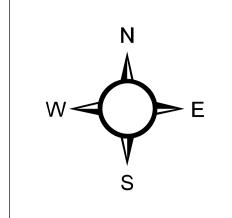
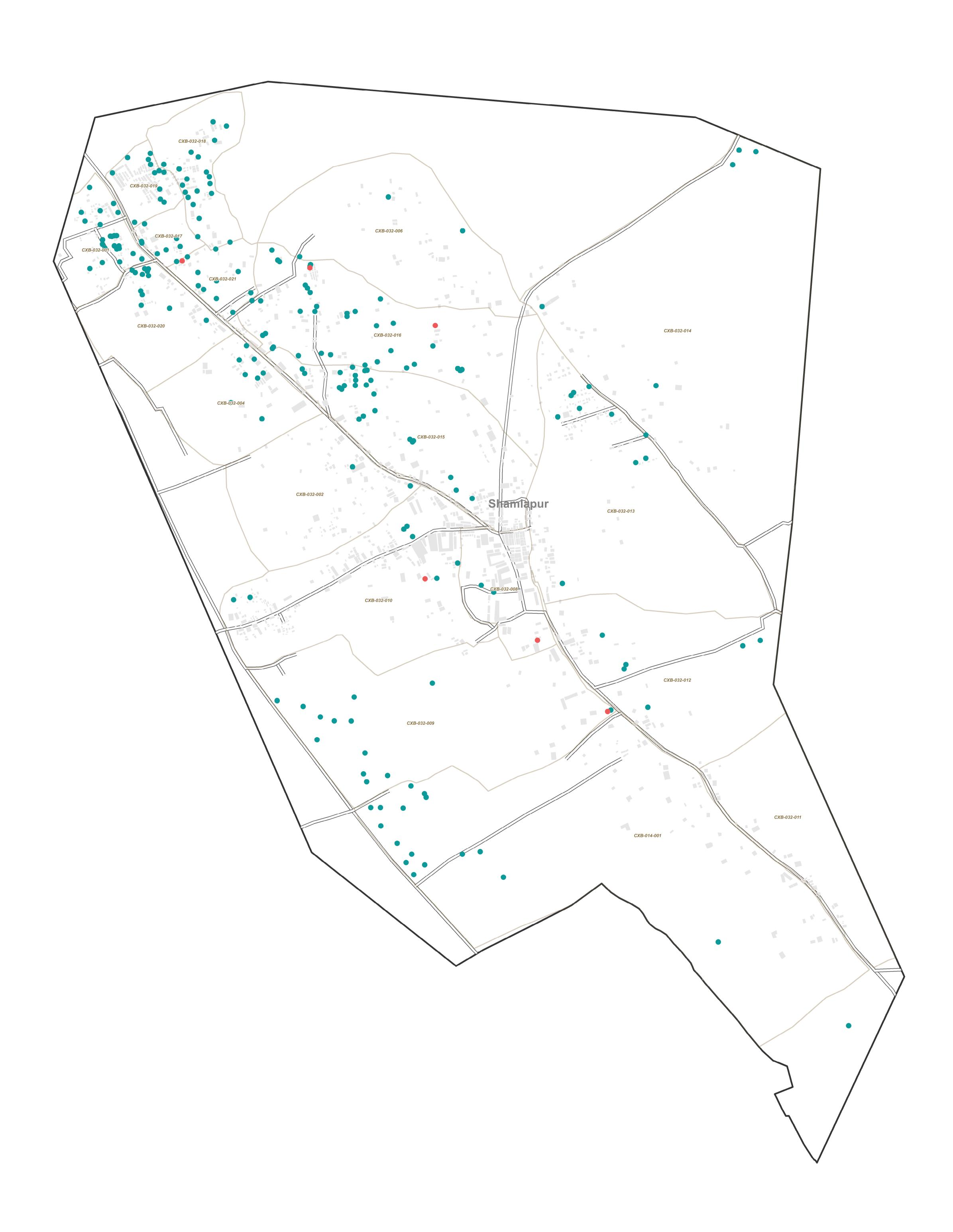
SCG INTER SECTOR COORDINATION GROUP

## BANGLADESH - Rohingya Refugee Crisis - Cox's Bazar District Shamlapur - Functioning latrines, by latrine block

For Humanitarian Purposes Only Production date: 28 May 2018





Scale for A0 - 1:3.340 0 50 100 Meters



## Proportion (%) of functioning latrines in each block

- 0 24% (6)
- 25 49% (0)
- 50 74% (0)
- 75 100% (220)

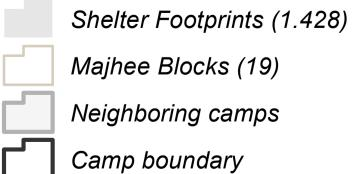
Note: Each point represents one block of latrines

## Road network

Highway

Military Road /
Vehicle Road

Pathways



Elevation Contours

River; Water Body

Data Sources:
Camp Infrastructure - REACH (22 April to 10 May)
Shelter Footprints - REACH / UNOSAT (April)
Roads / Footpaths - ISCG / OSM / REACH
Camp / Majhee / Admin Boundaries - ISCG / IOM / OCHA

Coordinate System: WGS 1984 UTM Zone 46N Projection: Transverse Mercator Contact: reach.mapping@impact-initiatives.org

Note: Data, designations and boundaries contained on this map are not warranted to be error-free and do not imply acceptance by the REACH partners, associates, donors mentioned on this map.

\* Reach data can be found on:







