
CAMP COORDINATION

Camp Infrastructure



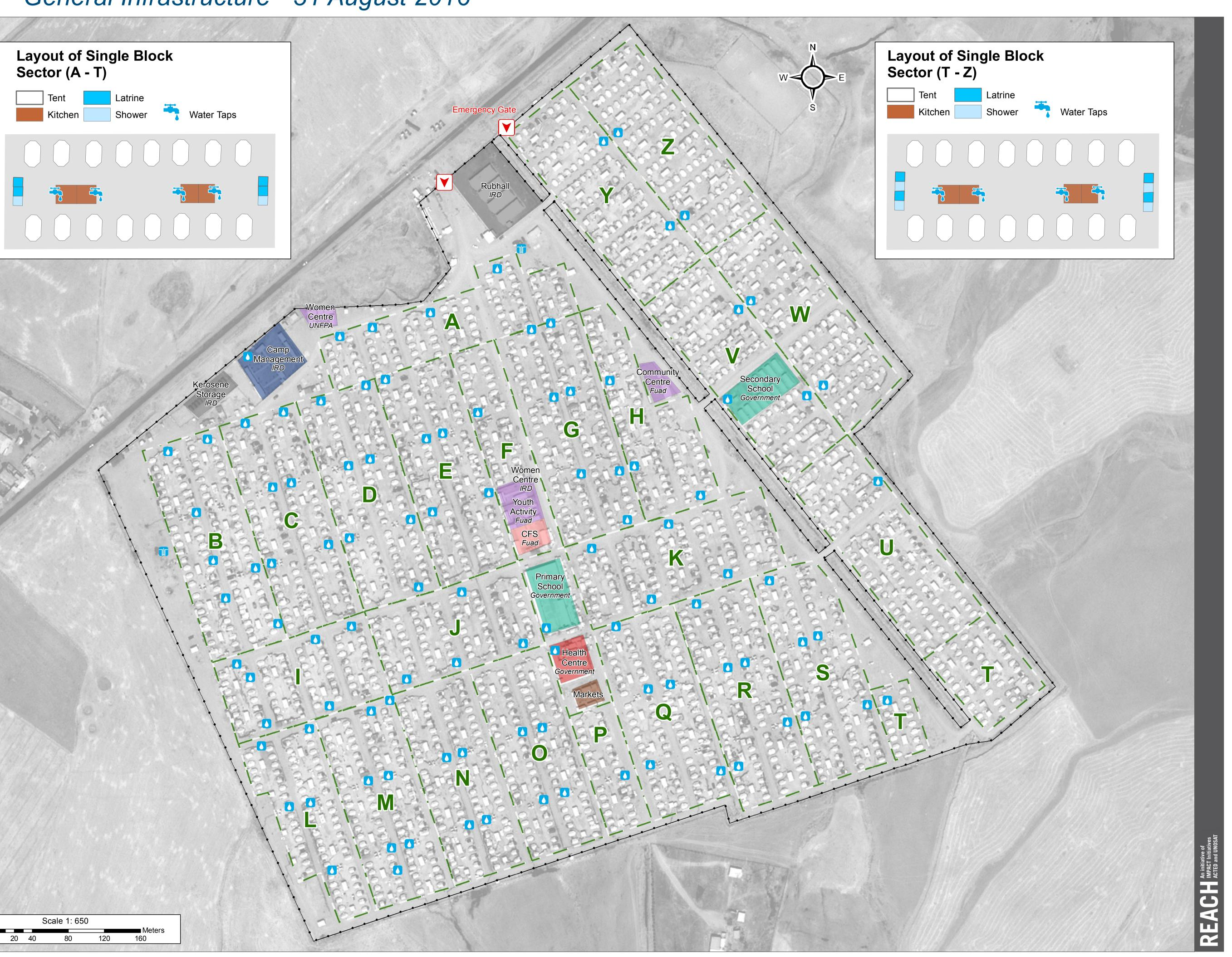
GPS Coordinates of Camp Location: Longitude: 44° 31' 48.575" E (44.51667) Latitude: 35° 19' 46.44" N (35.32957)

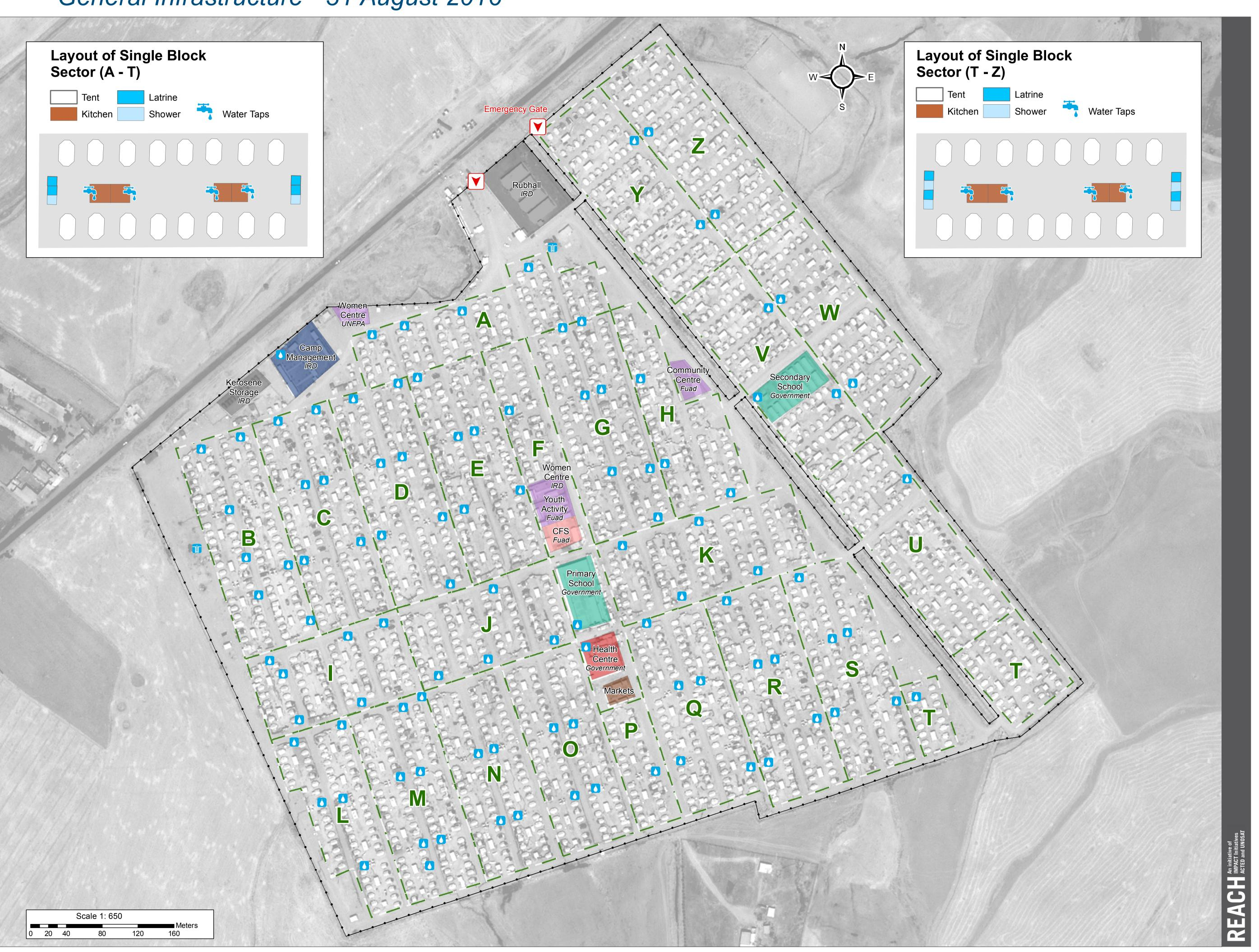
Thematic Data: - 31/08/2016 REACH Administrative boundaries: GADM Background imagery: 29/07/2016 Airbus Projection: WGS 1984 UTM Zone 38N Contact : iraq@reach-initiative.org File: IRQ_MAP_IDP_Laylan_23Nov2016

Note: Data, designations and boundaries contained on this map are not warranted to be error-free and do not imply acceptance by the REACH partners, associates or donors mentioned on this map.



IRAQ - Kirkuk Governorate - Laylan General Infrastructure - 31 August 2016





For Humanitarian Purposes Only **Production date : 23 November 2016**