CAMP COORDINATION



 $\mathcal{A}_{\mathcal{N}}\mathcal{P}$



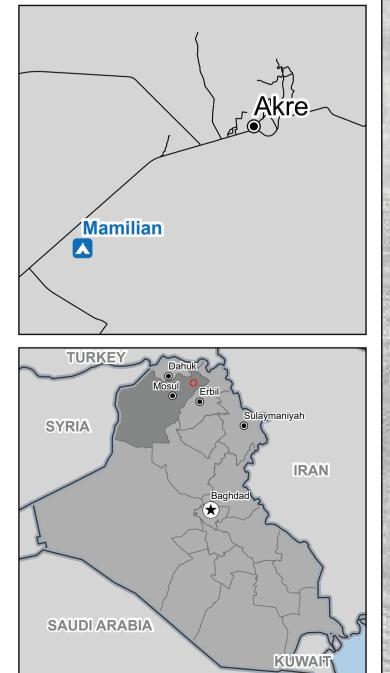
GPS Coordinates of Camp Location: Longitude: 43° 47' 59" E (43.799722) Latitude: 36° 41' 22.434" N (36.689565)

Thematic Data: 10/8/2018 - REACH Administrative boundaries: GADM

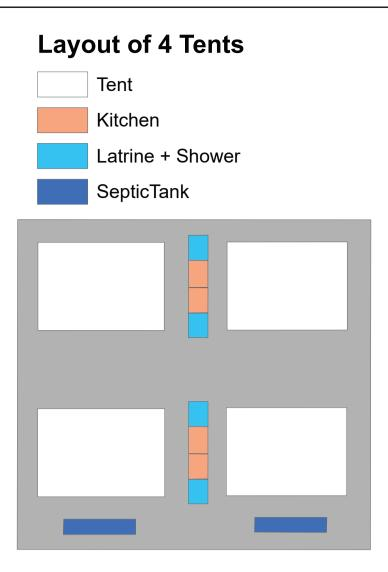
Satellite Imagery: GeoEye-1 from 13/08/2018 Copyright: ©2018, DigitalGlobe. Source: US Department of State, Humanitarian Information Unit, NextView License

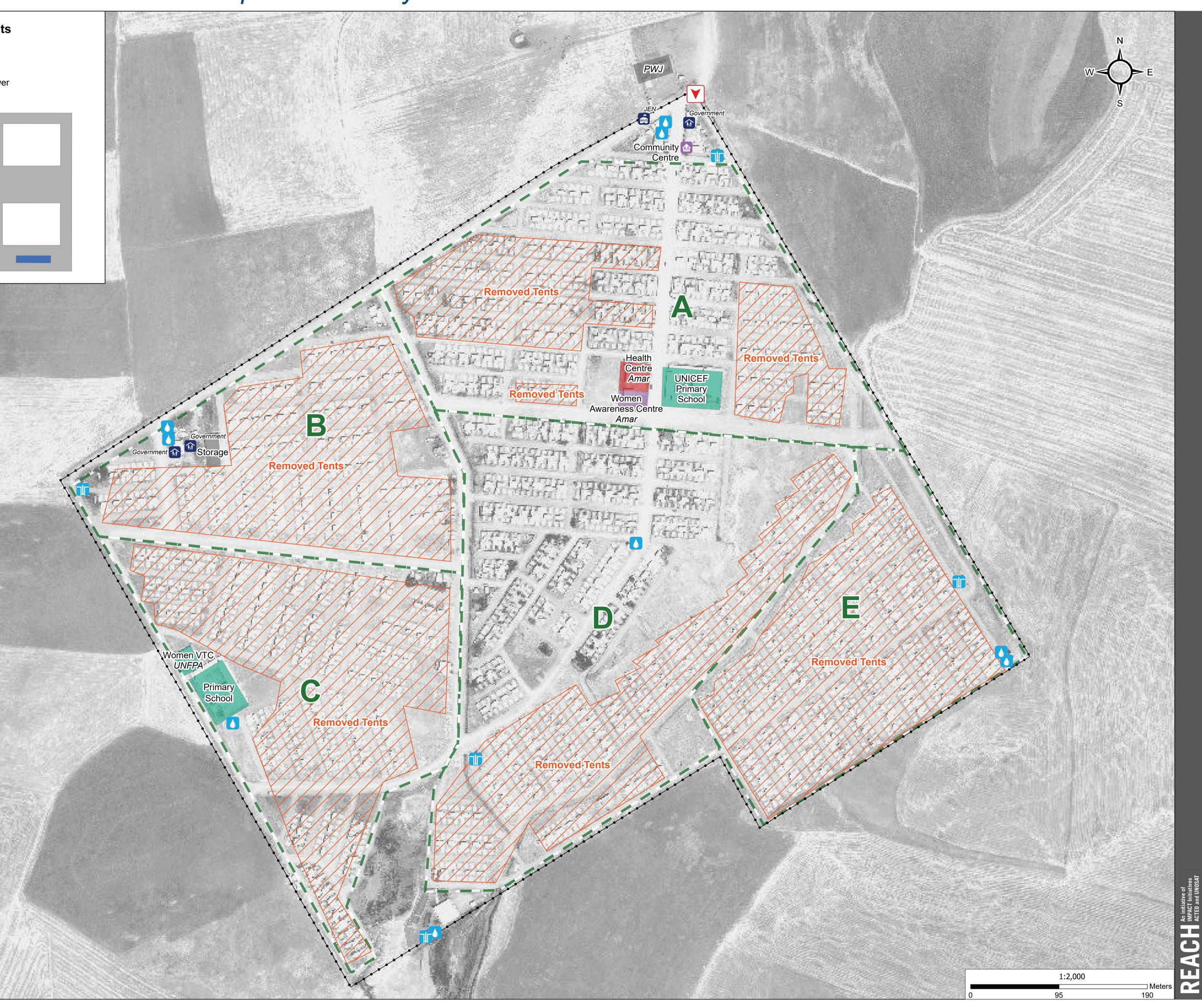
Projection: WGS 1984 UTM Zone 38N Contact : iraq@reach-initiative.org File: IRQ_Map_IDP_Mamilian_10Aug2018

Note: Data, designations and boundaries contained on this map are not warranted to be error-free and do not imply acceptance by the REACH partners, associates or donors mentioned on this map.



IRAQ - Mamilian Camp *General Infrastructure - Updated 15 July 2018*





For Humanitarian Purposes Only Production date: 15 July 2018