WASH Site Profile - Camp 25 (Ali Khali)

Teknaf, Cox's Bazar, Bangladesh (October 2018) GPS Coordinates: 92.2471, 20.9793

Site Overview **Key WASH Infrastructure Location Map** This profile provides an overview # of individuals: 9,697 # of latrines: 431 of water, sanitation and hygiene (% functional and (WASH) infrastructure within Camp safe²): 25 (Ali Khali) in Teknaf, Cox's Bazar. # of households: 2,183 (90%) Primary data for this round was collected from 17 September to 22 October 2018.¹ Findings should # of improved water sources:3 130 # of shelters: 1,928 (% functional): (87%) be considered indicative only. Full # of individuals camp dataset is available on HDX. 276 5 # of washrooms: per shelter:

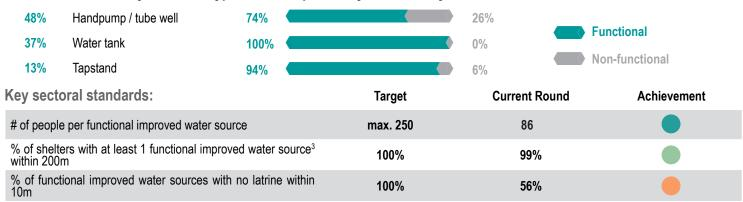
Water Access

WASH Sector

Cox's Bazar

Summary

Three most commonly identified types of water points, by functionality:



Sanitation

Latrine characteristics:

Functionality and safety		Functionality			
90% 10%	Functional (non-full) and safe ² Non-functional and / or unsafe	0	95% 5%	Functional (non-full) Non-functional	
Safety Lighting					
97% 3%	Safe² Unsafe	0	2% 98%	With lights Without lights	
Key sectoral standards:		Target		Current Round	Achievement
# of people per functional (non-full) and safe latrine ²		max. 20		25	
# of people per functional (non-full) latrine		max. 20		24	
# of people per safe latrine ²		max. 20		24	
$\%$ of shelters with at least one functional and safe latrine^2 block within 50m		100%		87%	

Targets based on long term WASH Sector Standards / Indicators for the Rohingya response, Sphere Minimum Standards as well as Department of Public Health and Environment (DPHE) Minimum Standards.
Minimum standard/indicator reached,
75%-99% minimum standard/indicator reached,
50-74% minimum standard/ indicator reached, Less than 50% of minimum standard/indicator reached.

1. REACH enumerators conducted a full sweep of all sites and camps (as per boundaries defined by ISCG) and used an Open Data Kit (ODK) form to log all key infrastructure observed during this sweep, with further

details to be logged for WASH infrastructure. 2. Safe refers to fully covered latrines (i.e. a latrine with four walls, a roof and a lockable door). 3. This includes handpumps / tube wells, tapstands and water tanks.



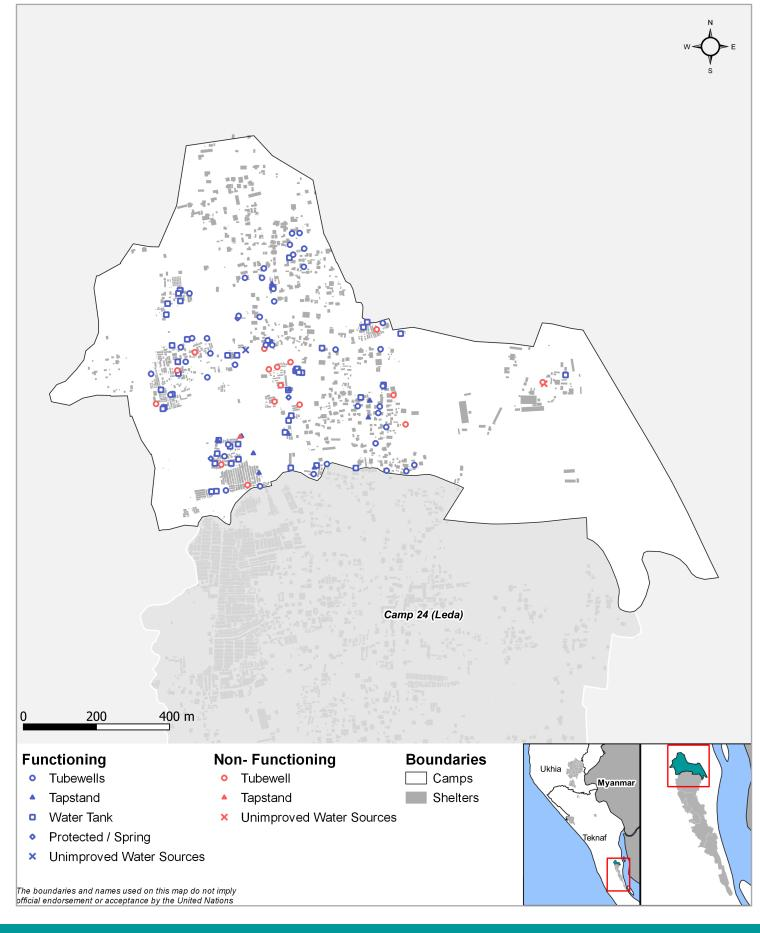


WASH Site Profile - Camp 25 (Ali Khali) Teknaf, Cox's Bazar, Bangladesh (October 2018) GPS Coordinates: 92.2471, 20.9793



Water Access

WASH Sector Cox's Bazar



For more information, please contact REACH: bangladesh@reach-initiative.org

2

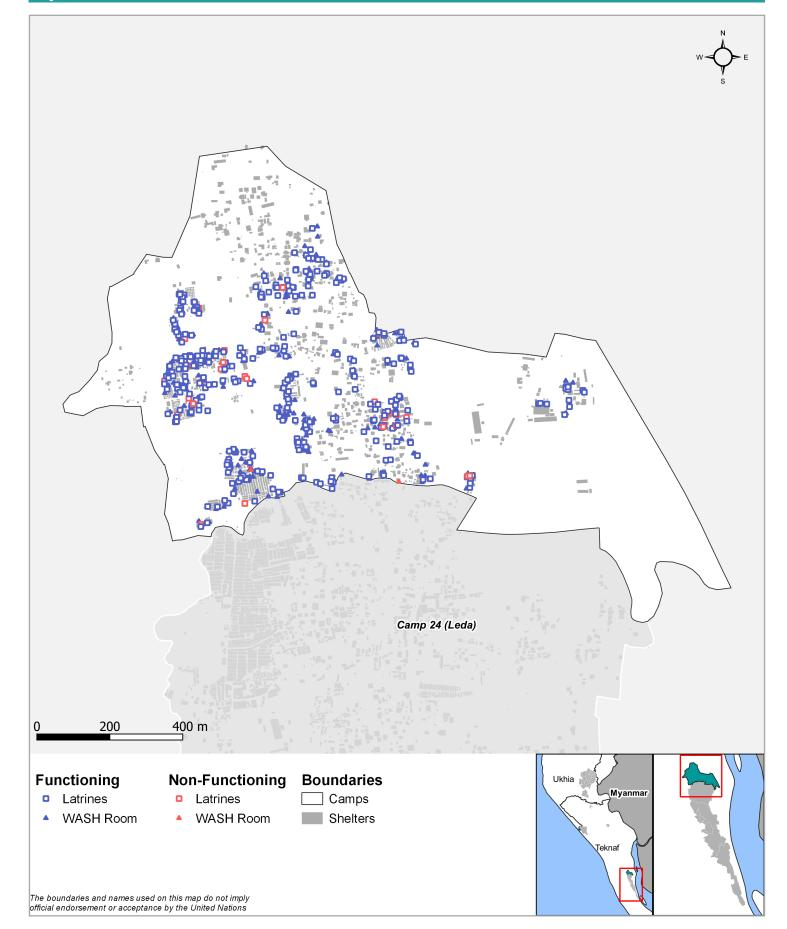
WASH Site Profile - Camp 25 (Ali Khali) Teknaf, Cox's Bazar, Bangladesh (October 2018) GPS Coordinates: 92.2471, 20.9793



Sanitation

WASH Sector

Cox's Bazar





For more information, please contact REACH: bangladesh@reach-initiative.org

3