WASH Site Profile - Nayapara EXP

Teknaf, Cox's Bazar, Bangladesh (May 2018) GPS Coordinates: 20.9601, 92.2501



Summary

This profile provides an overview of water, sanitation and hygiene (WASH) infrastructure within Nayapara EXP in Teknaf, Cox's Bazar. Primary data for the sixth round was collected between 22 April - 12 May 2018.¹ Findings should be considered indicative only. The full camp dataset is available on HDX.

WASH Sector

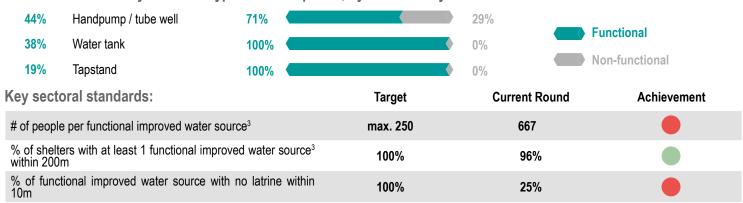
Cox's Bazar

Site Overview		Key WASH Infrastructure		L
# of individuals:	29,358	# of latrines:	332	U
# of households:	6,570	(% functional and safe ²):	(70%)	
# of shelters:	1,487	# of improved water sources: ³ (% functional):	50 (88%)	
<pre># of individuals per shelter:</pre>	19.7	# of washrooms:	234	



Water Access

Three most commonly identified types of water points, by functionality:



Sanitation

Latrine characteristics:

Functionality and safety	Functionality		
70% Functional (non-full) a 30% Non-functional and / o		88% Functional (non-full)12% Non-functional	
Safety	Lighting		
78% Safe ² 22% Unsafe	0	0%With lights100%Without lights	
Key sectoral standards:	Target	Current Round	Achievement
# of people per functional (non-full) and safe latrine	² max. 20	127	
# of people per functional (non-full) latrine	max. 20	101	
# of people per safe latrine ²	max. 20	114	
% of shelters with at least one functional and safe la within 50m	atrine ² block 100%	79%	

Targets based on long term WASH Sector Standards / Indicators for the Rohingya response, Sphere Minimum Standards as well as Department of Public Health and Environment (DPHE) Minimum Standards. Minimum standard/indicator reached, Teached, Teached, Teached, or within 25% of minimum standard reached, or within 26-50% of minimum standard reached, or within 26-50% of minimum standard reached, Teached, Teached, Teached, Teached, Teached, or within 26-50% of minimum standard reached, Teached, Teach

1 REACH enumerators conducted a full sweep of all sites and camps (as per boundaries defined by ISCG) and used a Kobo form to log all key infrastructure observed during this sweep. 2 'Safe' refers to fully covered latrines (i.e. a latrine with four walls, a roof and a lockable door).

3. This includes handpumps / tubewells, tapstands and water tanks.



For more information, please contact REACH: bangladesh@reach-initiative.org



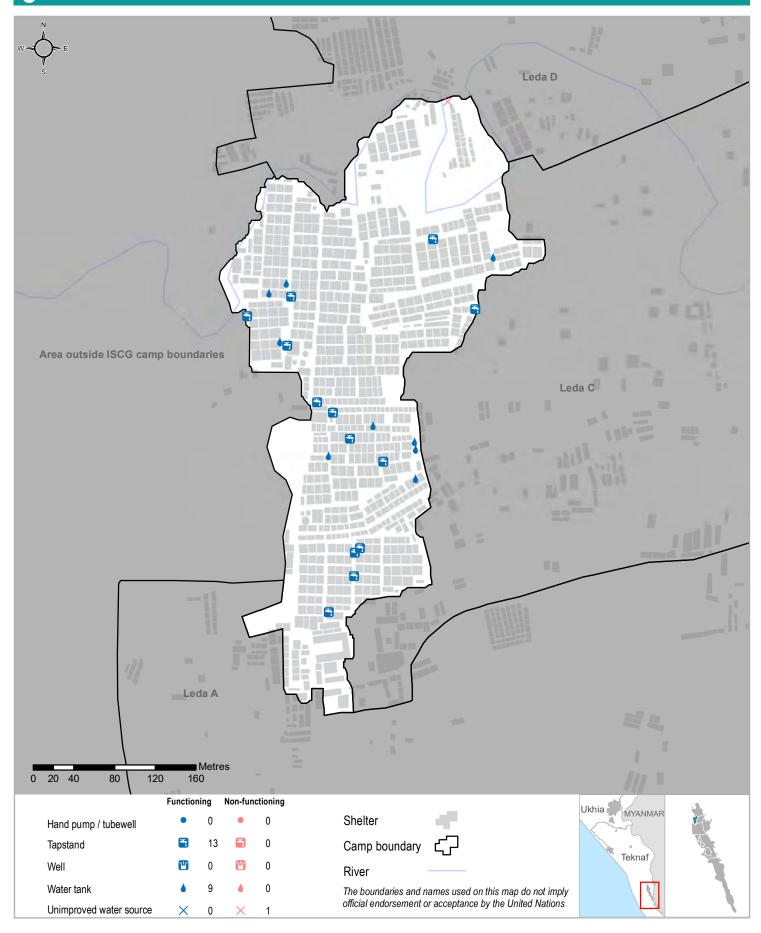


WASH Site Profile - Nayapara EXP

Teknaf, Cox's Bazar, Bangladesh (May 2018) GPS Coordinates: 20.9601, 92.2501



Water Access



ISCG

For more information, please contact REACH: bangladesh@reach-initiative.org

REACH An initiative of IMPACT Initiatives ACTED and UNOSAT

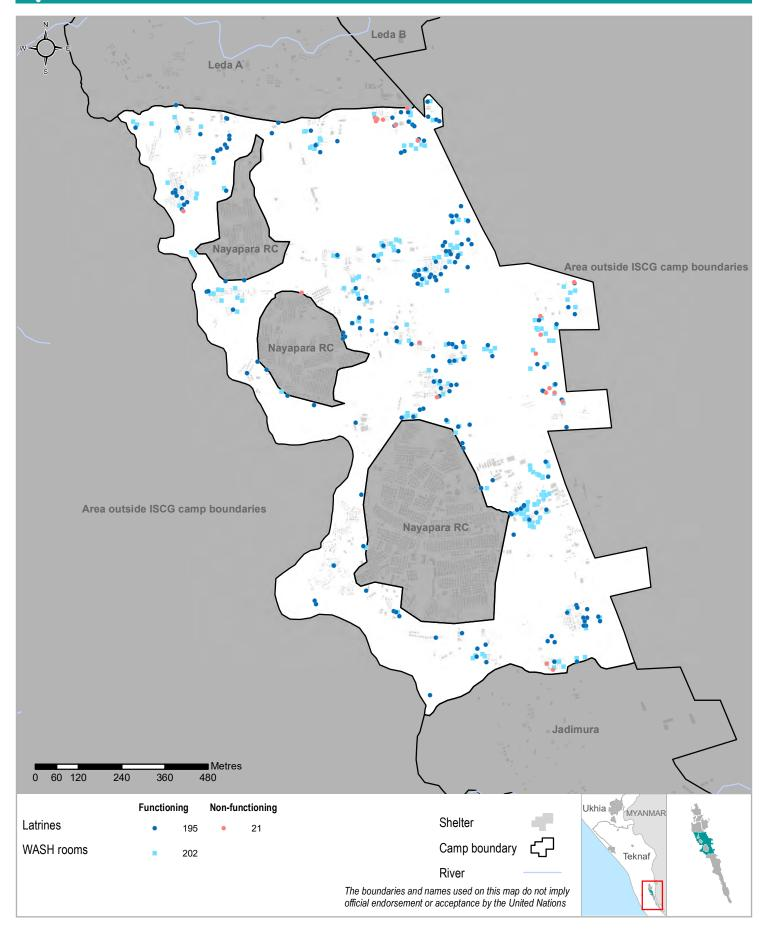


WASH Site Profile - Nayapara EXP

Teknaf, Cox's Bazar, Bangladesh (May 2018) GPS Coordinates: 20.9601, 92.2501



Sanitation





For more information, please contact REACH: bangladesh@reach-initiative.org

REACH An initiative of IMPACT Initiatives ACTED and UNOSAT