

WASH Site Profile - Unchiparang

Teknaf, Cox's Bazar, Bangladesh (February 2018) GPS Coordinates: 92.19777485 21.08911039



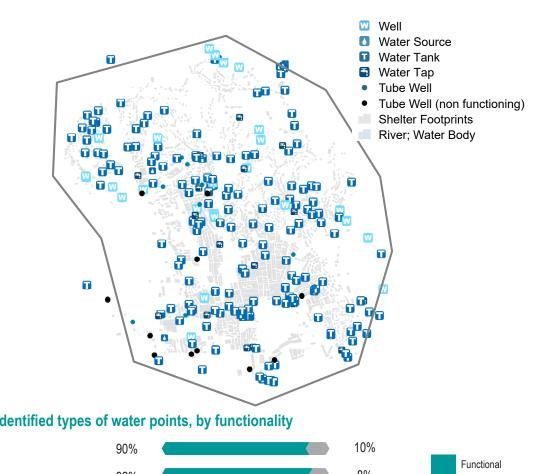
Location Map

Summary

This profile provides an overview of water, sanitation and hygiene infrastructure (WASH) within Unchiparang Camp in Teknaf, Cox's Bazar. Primary data for this round was collected between 4-20 February 2018.1 Findings should be considered indicative only.

Site Overview		Key WASH Infrastructure		
# of individuals:	21314	# of latrines (% functional):	756 (90%)	
# of households:	4332	% of safe latrines ² :	94%	
# of shelters:	3435	# of handpumps	24 (46%)	
# of individuals	6	(% functional):		
per shelter:		# of washrooms:	430	

Access to Water



Three most commonly identified types of water points, by functionality

72% Water tank	90%		10%	_
11% Unimproved well	92%		8%	Functional Non-functional
10% Tapstand	86%		14%	
Key sectoral achievements				
		Target	Current Round	Achievement
# of people per functional handpump		max. 500 ³	1938	
% of shelters with at least 1 functional ha	ndpump within 200m⁴	100%	99%	

Targets based on WASH Sector Standards/Indicators for the Rohingya response, Sphere Minimum Standards/Indicators as well as Department of Public Health and Environment (DPHE) Minimum Standards/Indicators
Minimum standard/indicator reached,
75%-99% minimum standard/indicator reached, • 50-74% minimum standard/indicator reached, • Less than 50% of minimum standard/indicator reached

¹ REACH enumerators conducted a full sweep of all sites and camps (as per boundaries defined by ISCG) and used an Open Data Kit (ODK) form to log all key infrastructure observed during this sweep, with further details to be logged for WASH infrastructure. ⁴ Safe refers to fully covered latrines (i.e. a latrine with four walls, a roof and a door) ³ This farget is based on standards for the medium and long term (3 months +), for the immediate phase (0-3 months) it is 1000. ⁴ The distance is based on standards for the long term (6 months+), for the immediate phase (0-3 months) it is 750 metres and for the medium phase (3-6 months) 500 metres.

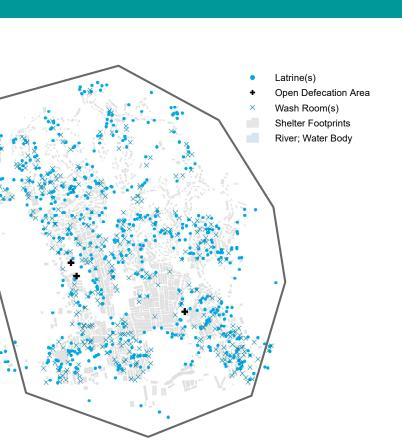


For more information, please contact REACH: bangladesh@reach-initiative.org





Cox's Bazar

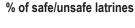


Latrine characteristics

% of functional/non-functional latrines



90% functional (non-full) latrines 10% non-functional latrines



94% 6%

Safe (roof, door, wall) Unsafe

% of latrines with/without lights

0% With lights 100% Without lights

Key sectoral achievements

	Target	Current Round	Achievement
# of people per functional (non-full) latrine	max. 50 ⁴	31	
# of people per safe latrine	N/A	30	N/A
% of shelters with at least one functional latrine block within 50m	100%	99%	
% of functioning handpumps with no latrine within 10m	100%	18%	

Targets based on WASH Sector Standards/Indicators for Rohingya response, Sphere Minimum Standards/Indicators as well as DPHE Minimum Standards/ Indicators • Minimum standard/indicator reached, • 75%-99% minimum standard/indicator reached, • 50-74% minimum standard/indicator reached, Less than 50% of minimum standard/indicator reached

⁴ This target is based on standards for the long term (6 months +), for the immediate phase (0-3 months) it is 100 and for the medium phase (3-6 months) 75.



