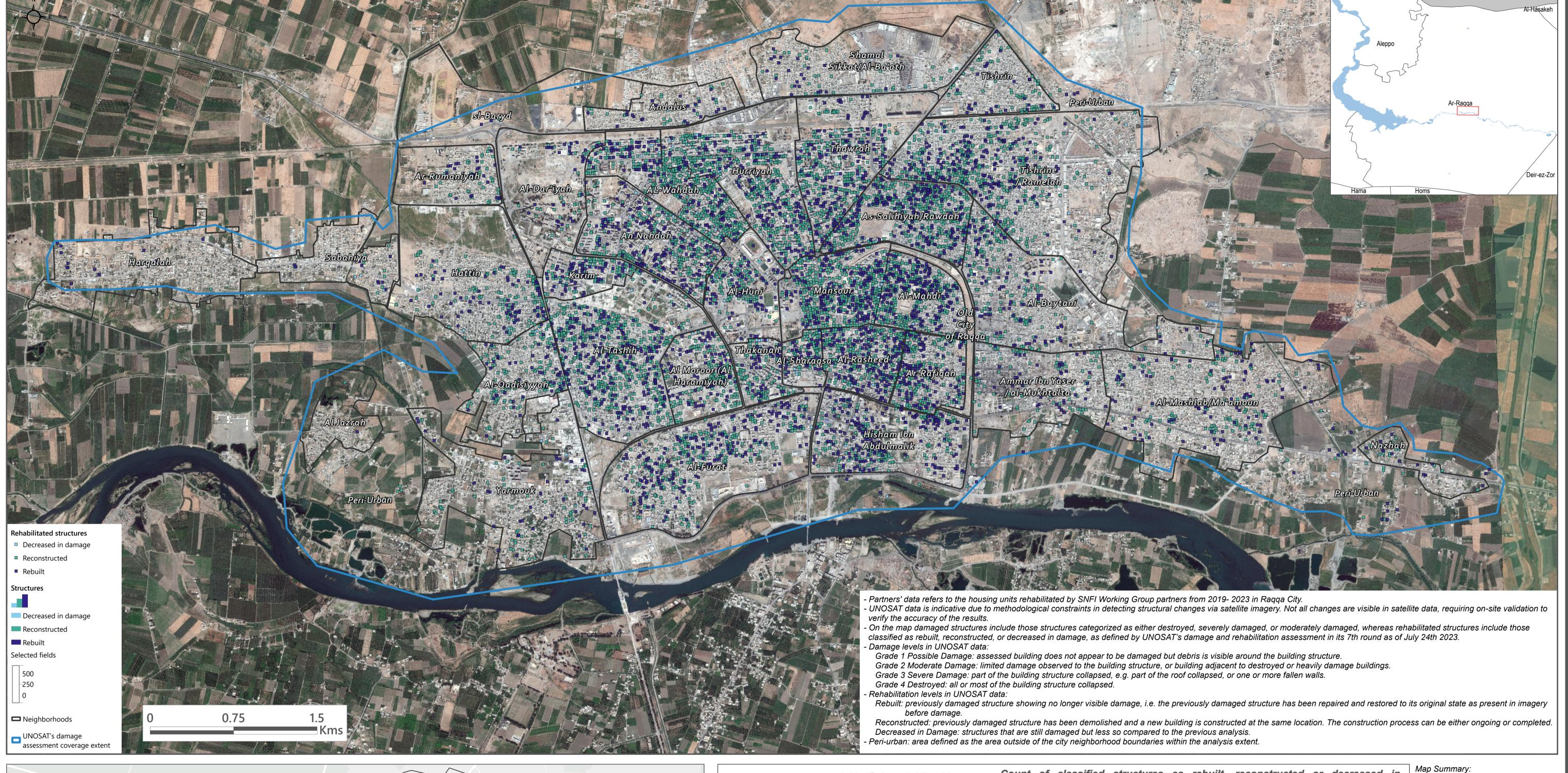
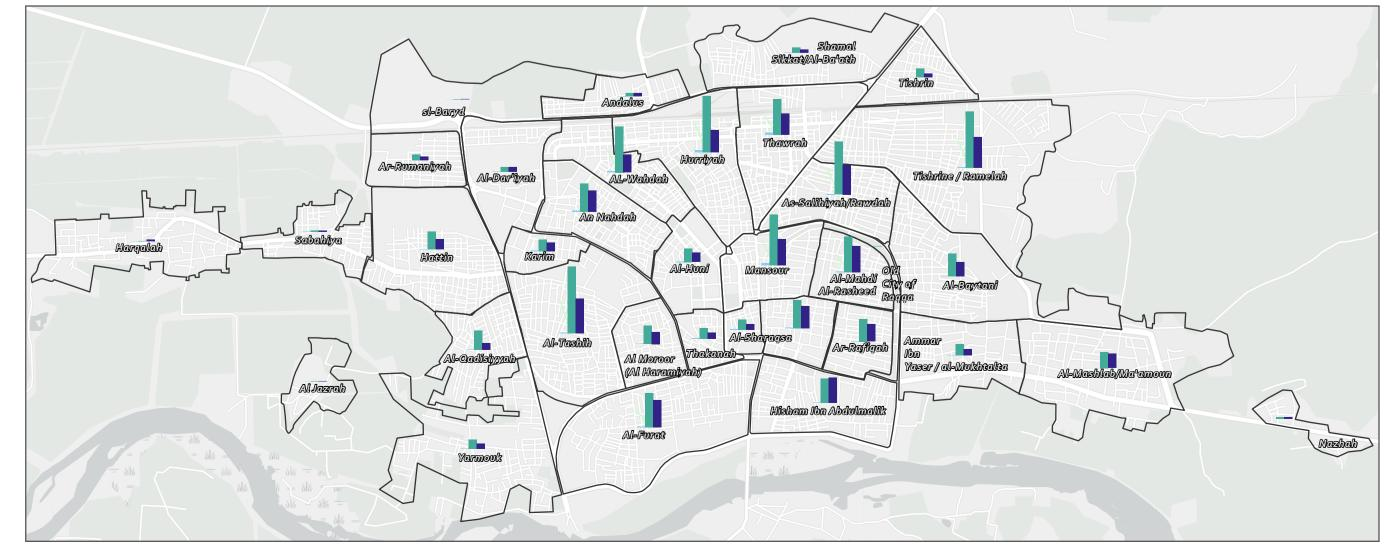
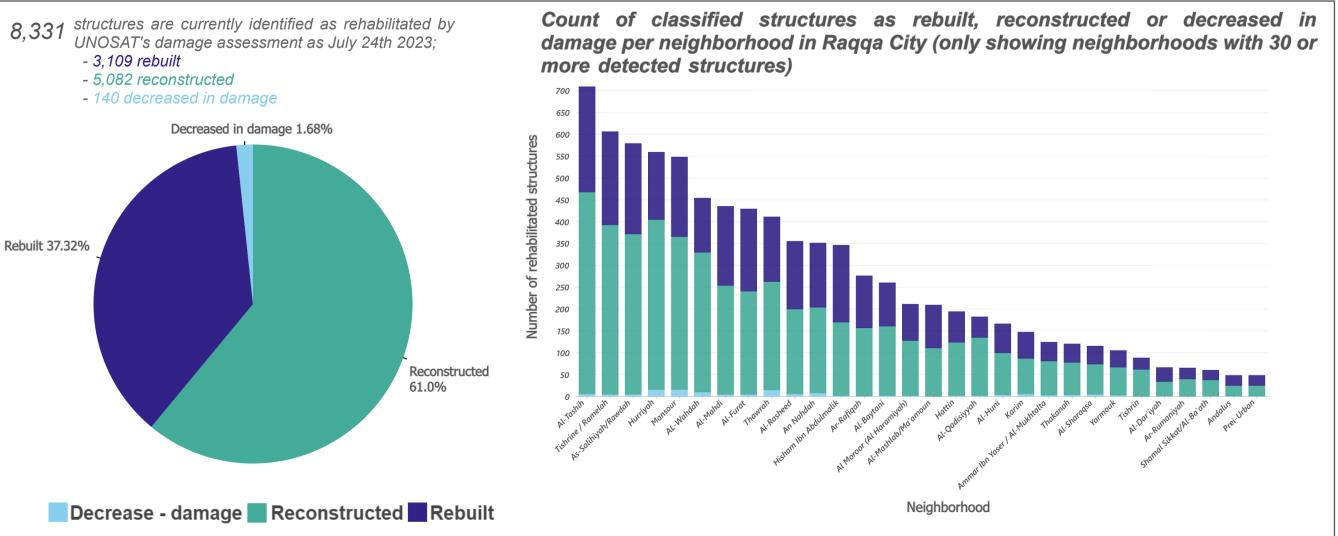
Syrian Arab Republic - Northeast Syria (NES) - Raqqa City

Damage & Rehabilitation Assessment: Locating rehabilitated structures - 24th of July 2023







Map Summary:
This map visually depicts the rehabilitated structures categorized by UNOSAT's damage and rehabilitation assessment in it's 7th round (July 24th

Data sources:

REACH re-work of © OpenStreetMap contributors.
© OpenStreetMap contributors: Waterway/Lake
Satellite Imagery: ©2023 Maxar/DigitalGlobe and
GeoEye-1 from September 11, 2023.
UNOSAT: structure damage analysis on it's 7th
round (July 24th 2023) and neighborhood
administrative divisions.
Coordinate System:Deir ez Zor Syria Lambert
File: REACH_SYR_NES_RaqqaCity_Damage
Assessmetnt_LocatingRehabilitatedStructures_
2023 A1

Contact: reach.mapping@impact-initiatives.org

Note: Data, designations and boundaries contained on this map are not warranted to be error-free and do not imply acceptance by REACH partners, associates or donors mentioned on this map.