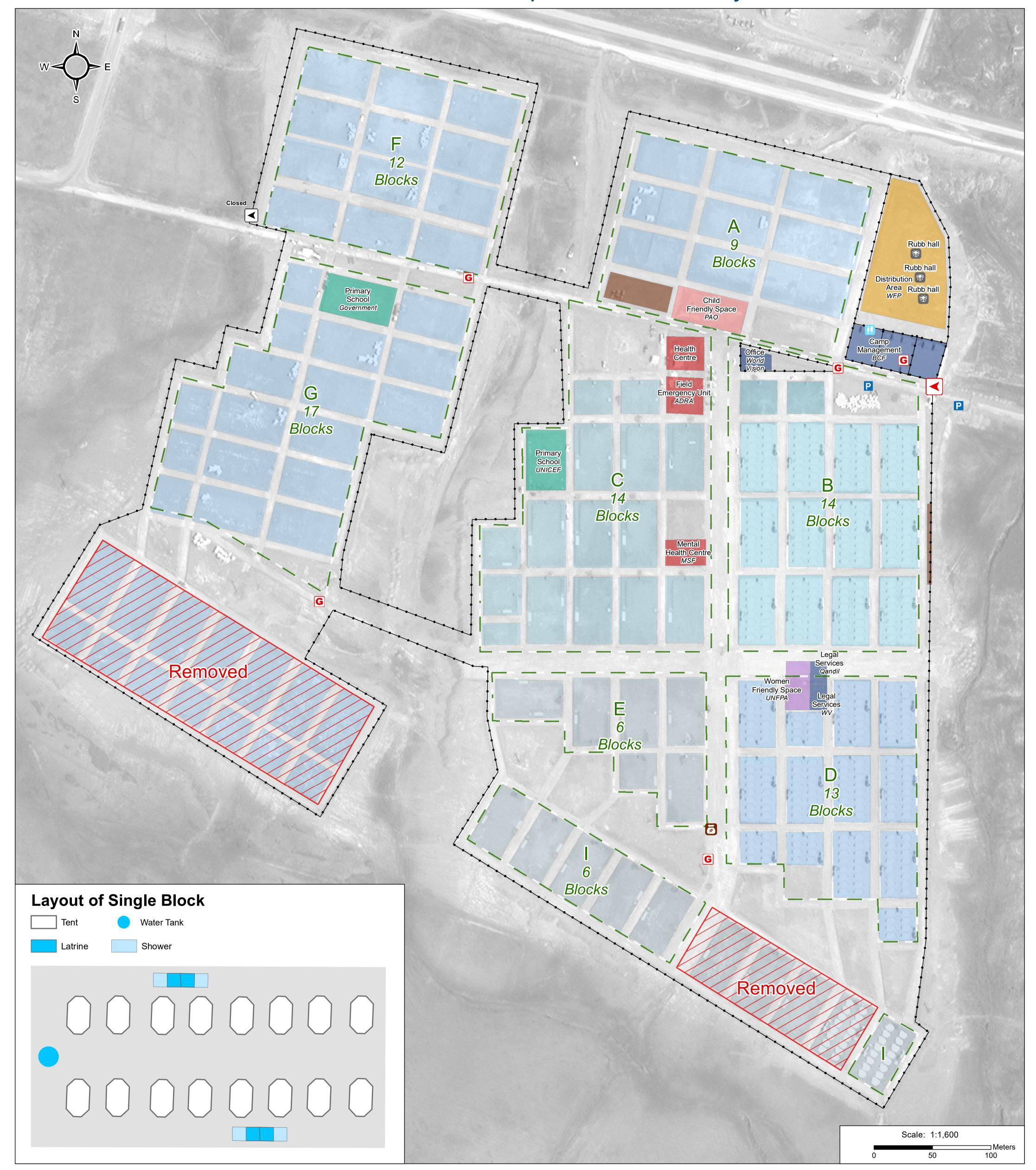
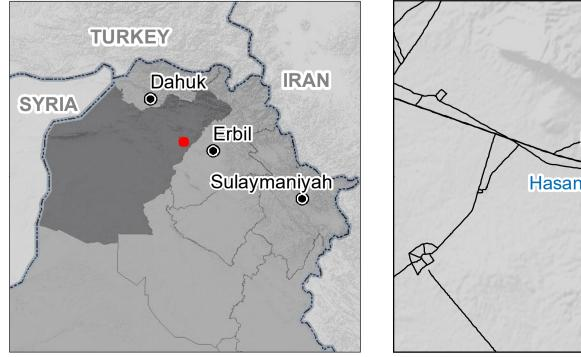


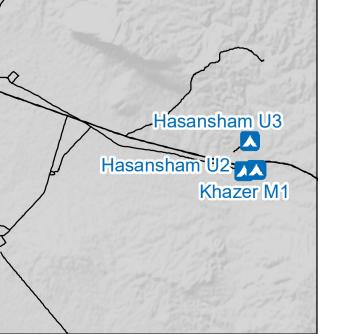
IRAQ - Hasansham U2 Camp

For Humanitarian Purposes Only Production date : 28 January 2018

General Infrastructure - Updated 18 January 2018







Camp Infrastructure

| Fence | Service | | Entrance |
|----------------|----------------|------------|--------------|
| Sector (A-F) | Child Friendly | | Gate |
| Block | Space | N U | Registration |
| Health | Storage | G | Generator |
| Office | | | Storage |
| Distribution | | Ρ | Parking |
| Education | | S | Shop |
| Community Area | | | Road |

Thematic Data: 18/01/2018 - REACH Administrative boundaries: GADM

GPS Coordinates

of Camp Location:

Longitude: 43°31'37.3"E (43.527020)

Latitude: 36°18'34.0"N

(36.309430)

Satellite Imagery: WorldView-2 from 04/04/2017 Copyright: DigitalGlobe Source: US Department of State, Humanitarian Information Unit, NextView License

Projection: WGS 1984 UTM Zone 38N

Contact : iraq@reach-initiative.org File: IRQ_Map_IDP_HasanshamU2_25Jan2018

Note: Data, designations and boundaries contained on this map are not warranted to be error-free and do not imply acceptance by the REACH partners, associated, donors mentioned on this map.

