

Wau Snapshot

Wau municipality, Western Bahr el Ghazal State, South Sudan

Summary

Wau protection of civilians site (PoC) was established in April 2014 following the oubreak of violence.

In the past months no new arrivals were record. There are indicators of some IDPs leaving the camp but the figures are not yet confirmed.

Data was provided by IOM DTM (as of 04/11/2015) and and camp manager (as of 28/10/2015) spatial data was provided by REACH (as of 29/07/2015).

Implementing Agencies

Site Overview

Site management: Site population: **Accommodation:** 125 structures

413 structures Planned capacity: 9,581 m²

IDP County of origin

1st largest group Rubkona County Other large groups Not specified

Location Map



* CCCM Mechanisms

The following structures are in place:

- **✓** Site management committee
- ✓ Chiefs' committee
- **✓** Women's committee (hygiene committee)
- ✓ Drainage committee

Reported Priority Needs

management as:

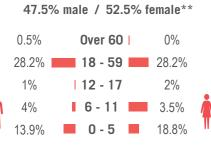
- **Health services**
- (new agency to take over helth activities)
- **Education** (text books for all grades)

Demographics

EDUCATION

HEALTH

PROTECTION

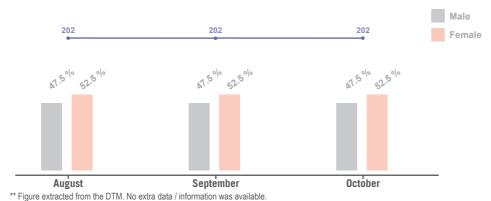


Vacant

UNHCR

SHELTER / NFI IOM, Unicef, UNHCR

Demographic Trends**



Sectoral Overview

Sectoral overview		Target***	Achieved	
Food	Food accessible on-site	Yes	Yes	
	Markets physically accessible from site	Yes	Yes	
Health	Health services are available on-site or within walking distance	Yes	Yes	
CCCM	Average open area per person	min. 30 m ²	47.4 m ²	
Shelter	% of families living in rakoobas/tukul	min 75%	0%	
	% of families living in makeshift shelters	0%	0%	
	Average number of individuals per tent	max 5	1.6	
	Average covered area per person****	min 4.2 m ²	10.8 m ²	
Water Sanitation	Liters of water available per person per day	min 15 L	10-15 L	
	# of persons per latrine (m/f)	max 20	N/A	
	# of persons per shower (m/f)	max 20	N/A	

^{***} Targets are based on minimum standards agreed with the CCCM Cluster . Target reached , . Target more than 50% reached, . Target less than 50% or not at all reached. . No data **** Wau PoC shelters averagely measure 17.5 m²

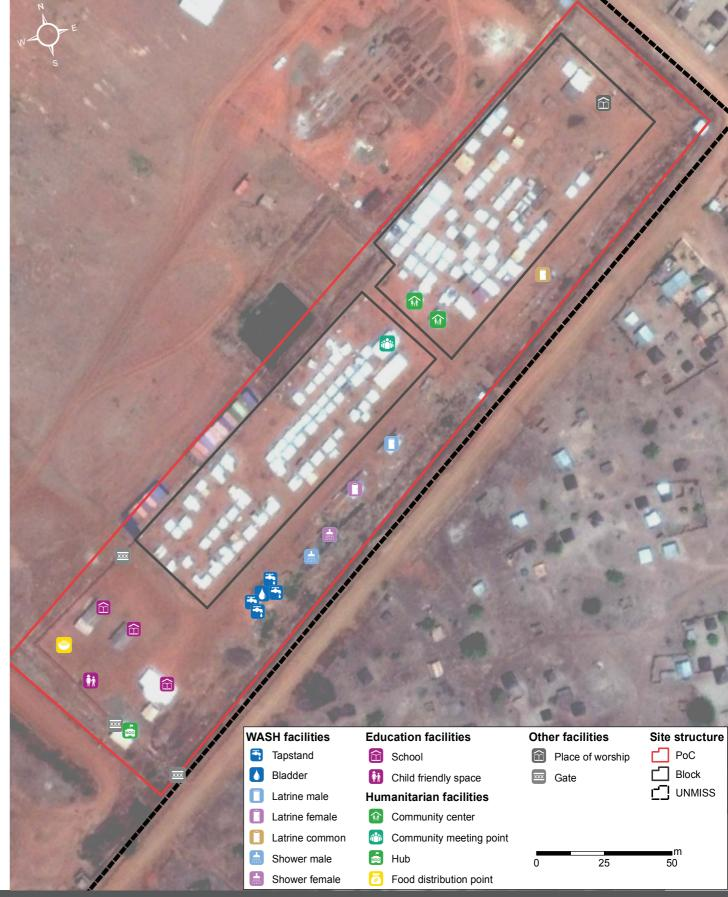
Priority needs were reported and ranked by camp

- **WASH and NFI**

Wau Site Map



November 2015





^{**} Population figure by IOM (as of 04 Nov 2015)