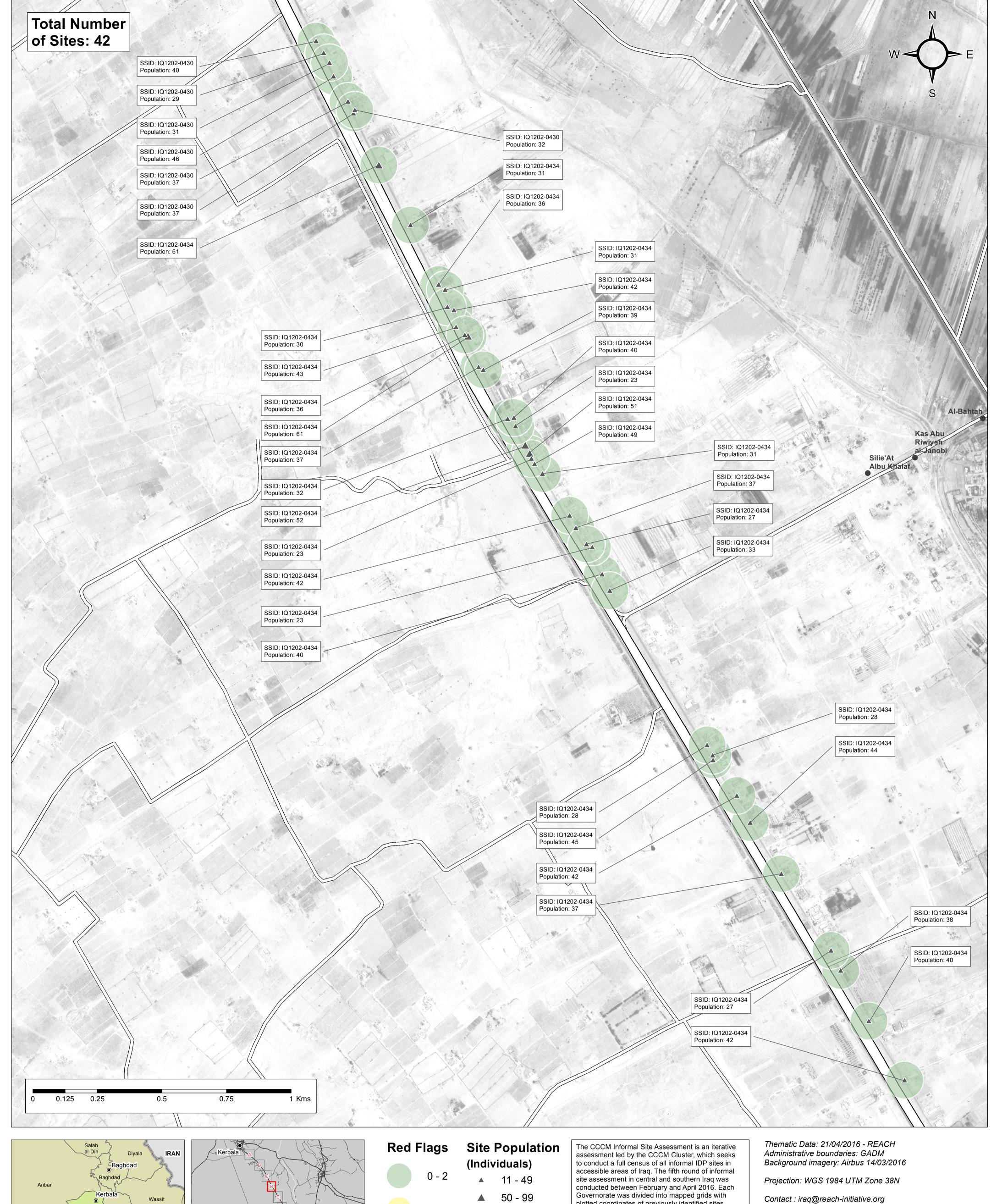
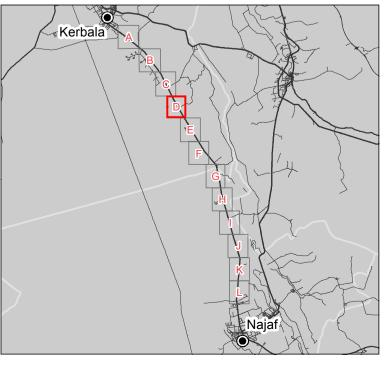
IRAQ - Kerbala Governorate - Map D

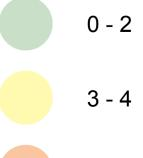
For Humanitarian Purposes Only Production date: 26 May 2016

Informal IDP sites along the Kerbala-Najaf Highway













50 - 99 100 - 149 150 - 199

200 - 255

Village Road

plotted coordinates of previously identified sites. Sites were identified based on existing data from previous rounds, together with information from communities. Each site was assigned a unique identifier (SSID), in order to facilitate the organization of data collection. This round of the Site Assessment integrated a red-flag alert mechanism, based on 20 multi-sector indicators. The total number of red flag concerns is presented as a score, and individual sites are coloured on a traffic-light scale, based on the number of red flags.

File: IRQ_Map_IDP_Kerbala_InformalSites_MapD_26MAY2016

Note: Data, designations and boundaries contained on this map are not warranted to error-free and do not imply acceptance by the REACH partners, associated, donors mentioned on this map.



