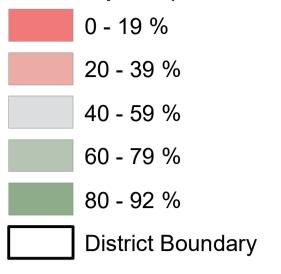
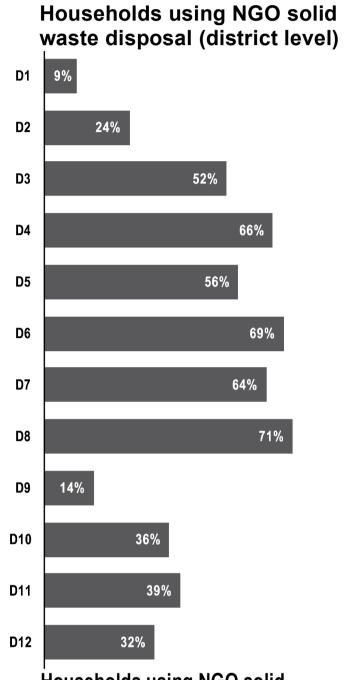


Households using NGO solid waste disposal (block level)



Households identified on this map are those who reposted using a solid waste disposal program run by an NGO, as opposed to those simply discarding their waste in a bin.



Households using NGO solid waste disposal (camp level): 45%

Data Sources: UNHCR, UNICEF, REACH

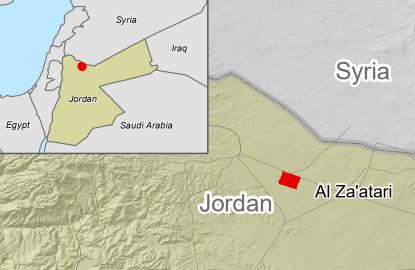
Satellite Acquisition Date: 30/06/2016 by DigitalGlobe Provided by: UNOSAT

Projection: WGS 1984 UTM Zone 37N

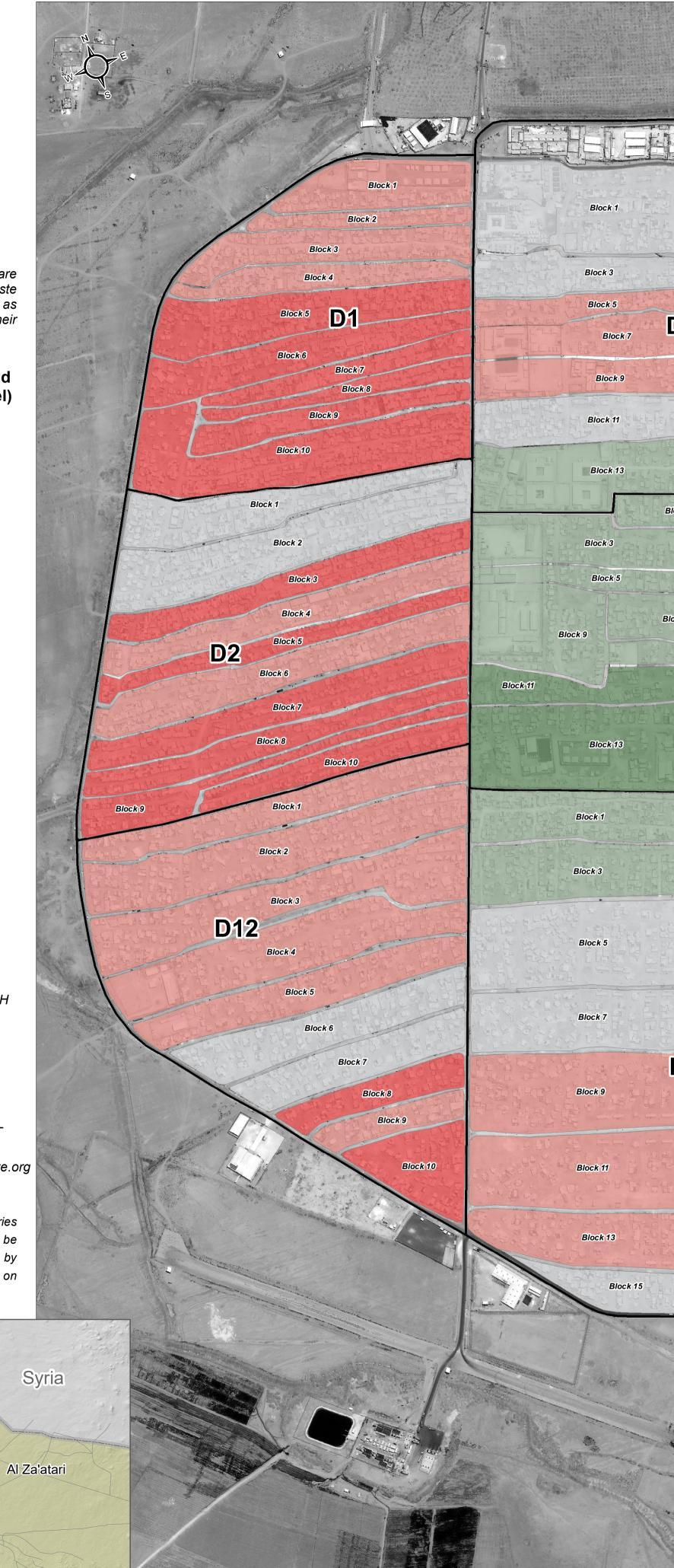
File: REACH_JOR_Map_Zaatari_PWIA_ NGO_Waste_Mar2017

Contact: jordan.mapping@reach-initiative.org

Note: Data, designations and boundaries contained on this map are not warranted to be error-free and do not imply acceptance by partners, associates or donors mentioned on this map.



JORDAN - Al Za'atari Refugee Camp Households Using NGO Solid Waste Disposal (Block Level) - March 2017



					A Participant and
D3	Block 2	Block 1	Block 2	Block 1	
	Block 6	Block 3 Block 5 Block 7	Block 6 Block 8	Block 3	Block 4
	Block 8 Block 10	Block 9	Block 10	Block 5	Block 6
	Block 12	Block 11	Block 12	Block 7	D6 Block 8
日本語のは	Block 14	Block 13	Block 14		
Block 1	Block 2	Block 15 Block 17	Block 16	Block 9	Block 10
Block 7 D4	Block 4	Block 17 Block 19	Block 18 Block 20	Block 11	Block 12
	Block 8			Block 13	Block 14
	Block 10	Block 21	Block 22	Block 15	Block 16
	Block 12			Block 17	Block 18
	Block 2	Block 1	Block 2	Block 1	Block 2
	Block 4	Block 3	Block 4	Block 3	Block 4
	Block 6	Block 5	Block 6	Block 5	Block 6
	Block 8	Block 7	Block 8	Block 7	Block 8
D11	Block 10	Block 9 D1	Block 10		Block 10
	Block 12	Block 11	Block12	Block 11	Block 12
	Block 14	Block 13	Block 14	Block 13	Block 14
	Block 16	Block 15	Block 16	Block 15	Block 16

For Humanitarian Purposes Only Production Date: 12 June 2017

For more information scan to visit the Open Street Map Portal



