
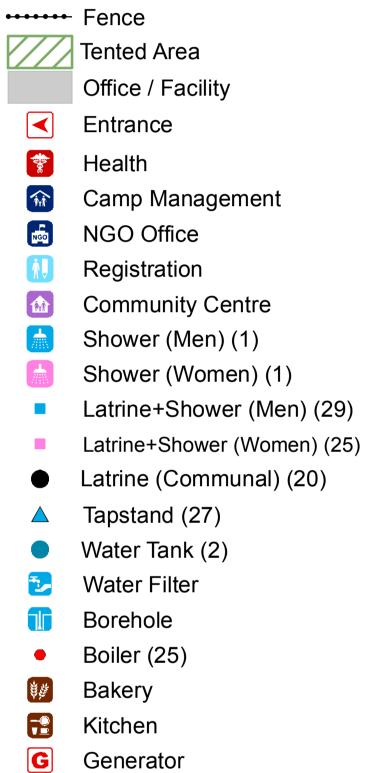
## CAMP COORDINATION AND CAMP MANAGEMENT



## **Camp Infrastructure**



Notes Tented

<u>Tented Areas</u> Areas and tent numbers created based on data collection from 13 September 2015

Data Source

Thematic Data: 13/09/2015 - REACH Administrative boundaries: GADM Background imagery: 18/07/2015 Projection: WGS 1984 UTM Zone 38N

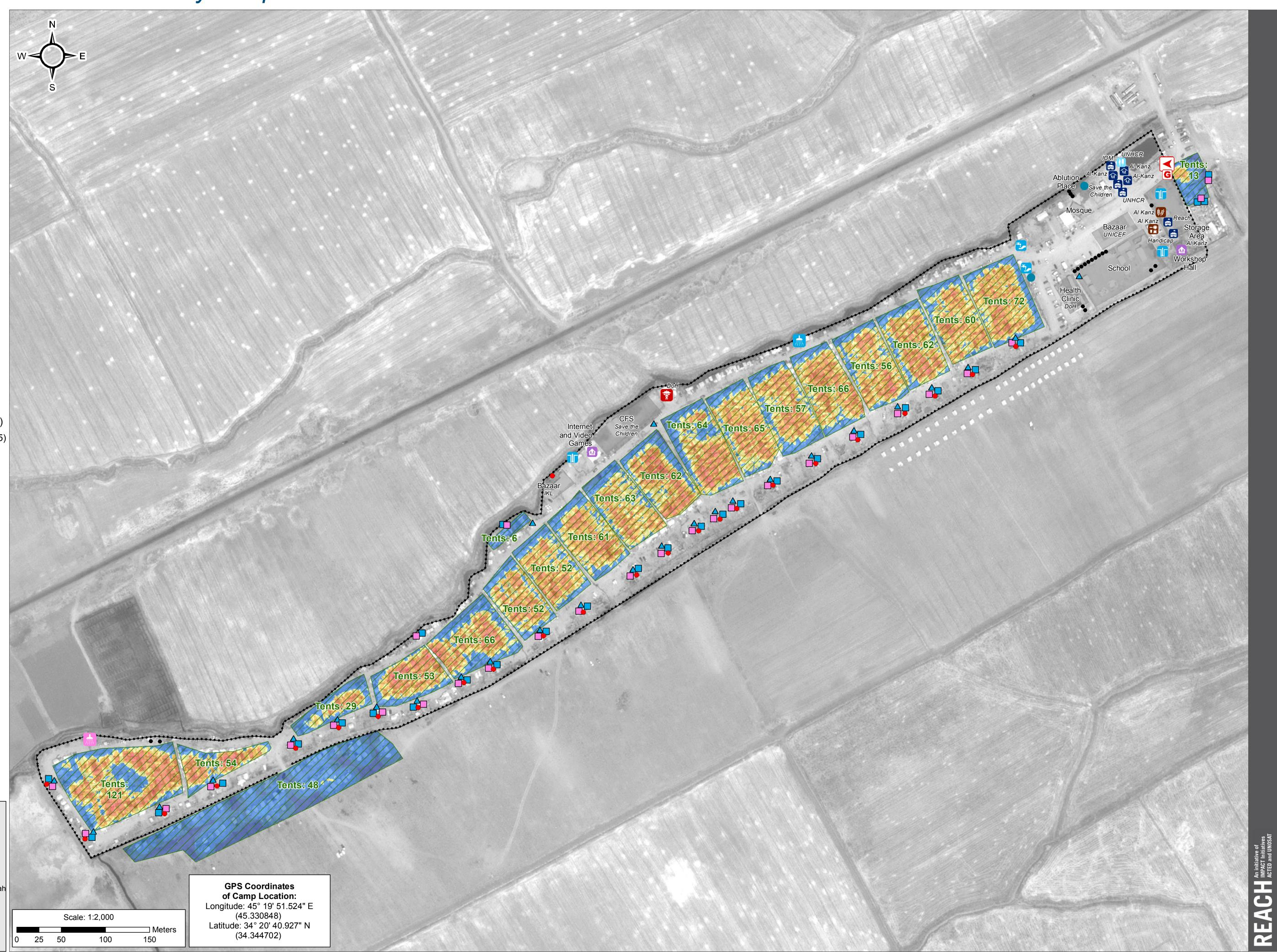
File: IRQ\_Map\_IDP\_AIYawaNew\_Tentdensity \_22Sep2015

Contact : iraq@reach-initiative.org

Note: Data, designations and boundaries contained on this map are not warranted to be error-free and do not imply acceptance by the REACH partners, associates or donors mentioned on this map.



## **IRAQ - Diyala Governorate - Aidn (Al Yawa New)** *Tent Density - September 2015*



## For Humanitarian Purposes Only Production date: 22 September 2015