
## Camp Infrastructure



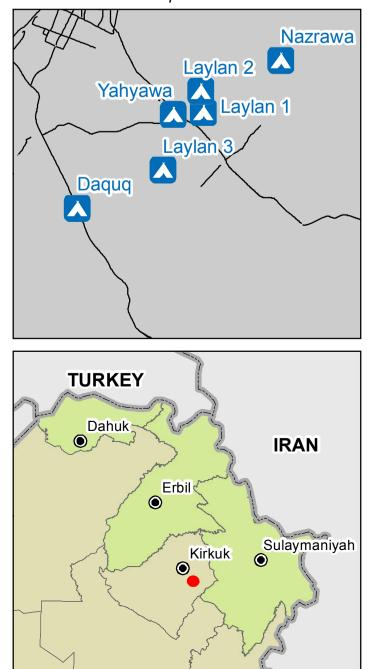
GPS Coordinates of Camp Location: Longitude: 44° 31' 45.155" E (44.529210) Latitude: 35° 19' 46.463" N (35.329573)

*Thematic Data: - 21/5/2017 REACH Administrative boundaries: GADM* 

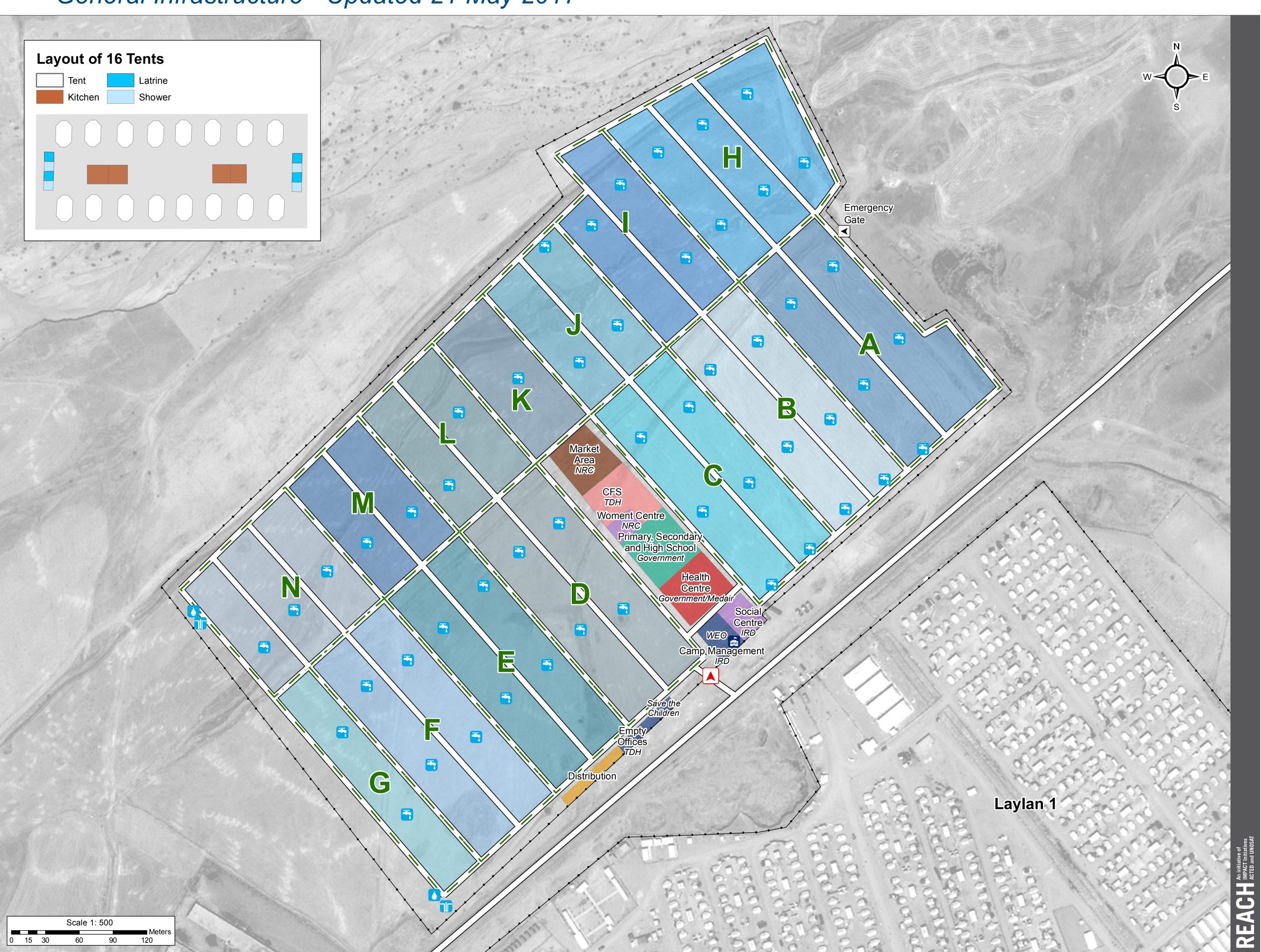
Satellite Imagery: Pleiades from 29/07/2016 Copyright: CNES Source: Airbus DS

Projection: WGS 1984 UTM Zone 38N Contact : iraq@reach-initiative.org File: IRQ\_MAP\_IDP\_Laylan2\_22May2017

Note: Data, designations and boundaries contained on this map are not warranted to be error-free and do not imply acceptance by the REACH partners, associates or donors mentioned on this map.



## **IRAQ - Kirkuk Governorate - Laylan 2 Camp** *General Infrastructure - Updated 21 May 2017*



## For Humanitarian Purposes Only Production date : 21 May 2017