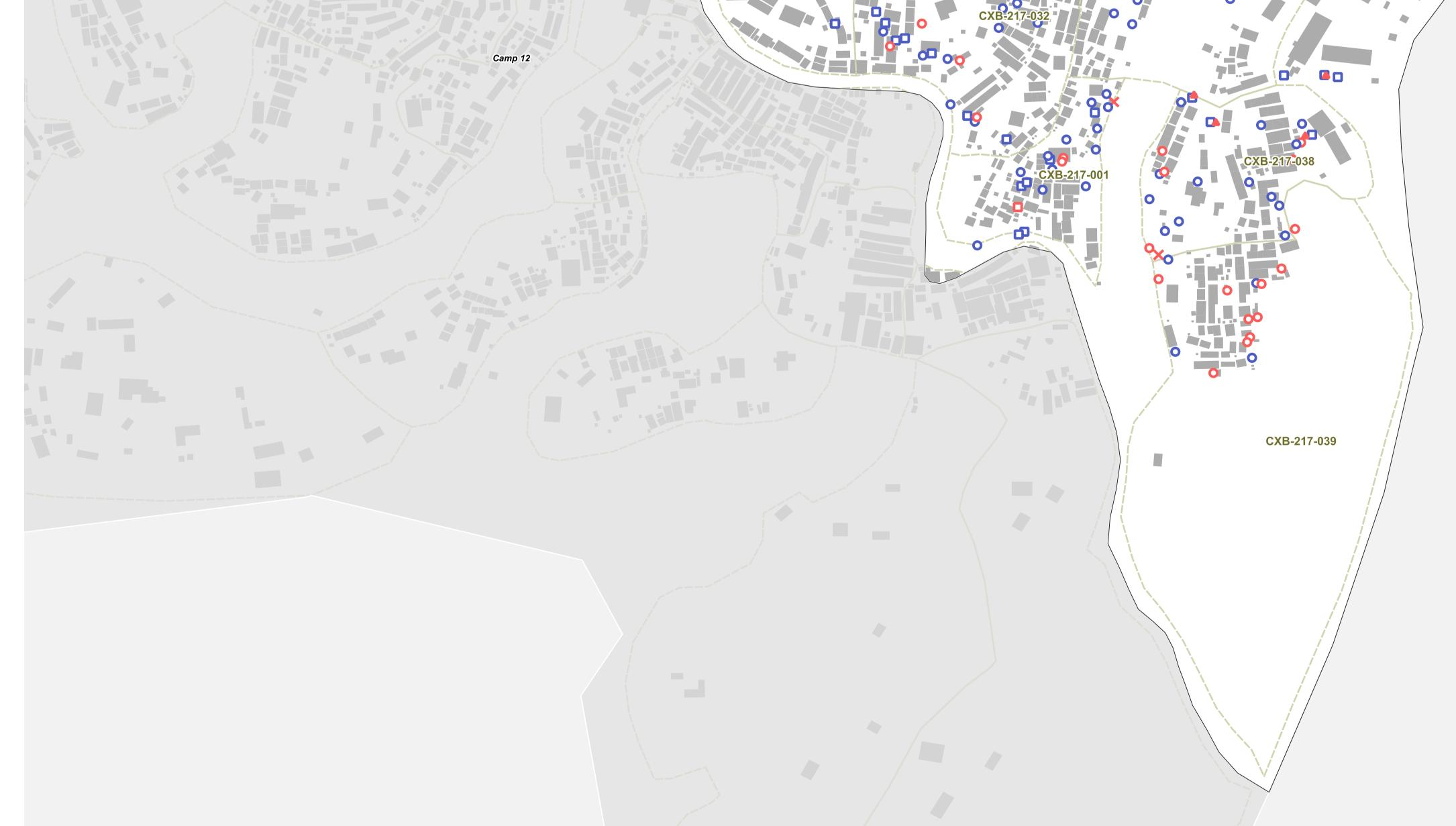


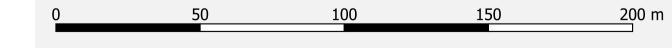
-CXB-217-017 CXB-217-071 CXB-217-050 CXB-217-063 CXB-217-063 00 000 000 0 CXB-2117-077 CXB-217-043 CXB-217-044 CXB-217-044 9 Cu CXB-217-032 CXB-217-032 CXB-217-034 CXB-21 **REACH_11**/02 000 0 CXB-217-033 0 0-1 СХВ-217-036 0

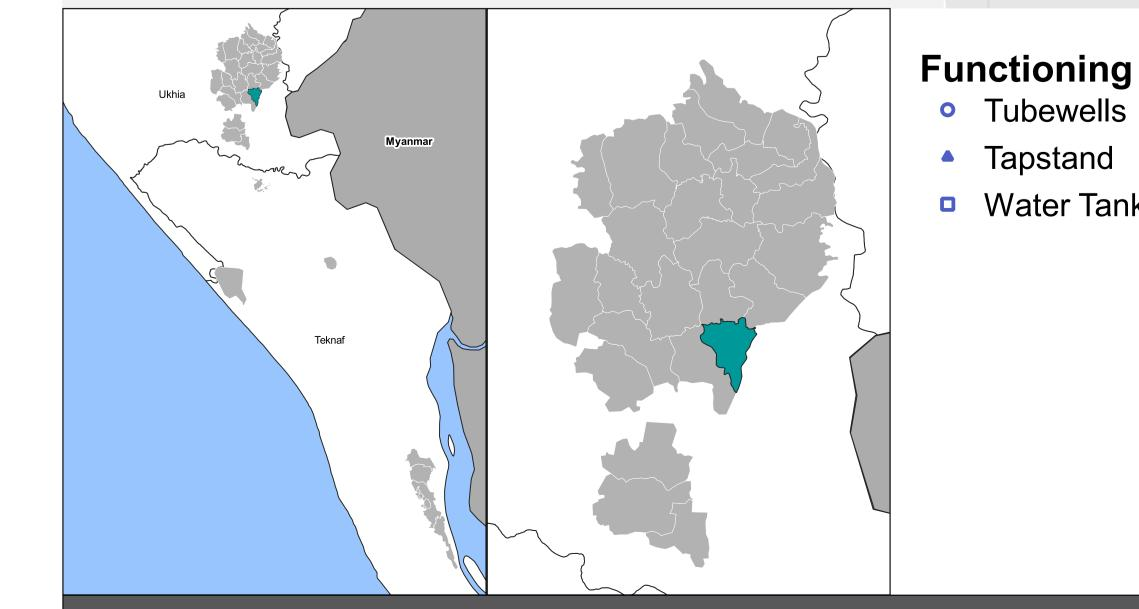


• Tubewells

Tapstand

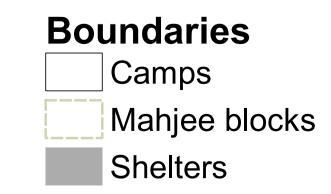
Water Tank





Non Functioning

- Tubewell
- Tapstand
- Water Tank
- × Unimproved Water Sources



Data Sources: Camp Infrastructure - REACH Shelter Footprints - OSM Camp / Majhee / Admin Boundaries - ISCG / IOM / OCHA

Coordinate System: WGS 1984 UTM Zone 46N Projection: Transverse Mercator Contact: reach.mapping@impact-initiatives.org

Note: Data, designations and boundaries contained on this map are not warranted to be error-free and do not imply acceptance by the REACH partners, associated, donors mentioned on this map.





Production date:10.09.2018



