

WASH Site Profile - Chakmarkul

Teknaf, Cox's Bazar, Bangladesh (December 2017)

GPS Coordinates: 21.134734 92.157370



Summary

This profile provides an overview of water, sanitation and hygiene (WASH) infrastructure within Chakmarkul in Teknaf, Cox's Bazar. Primary data for this round was collected between 29 November and 17 December 2017.1 Findings should be considered indicative only.

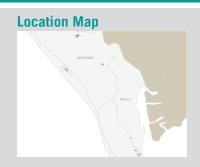
Site Overview

per shelter:

of individuals: 12913
of households: 3051
of shelters: 1617
of individuals 8

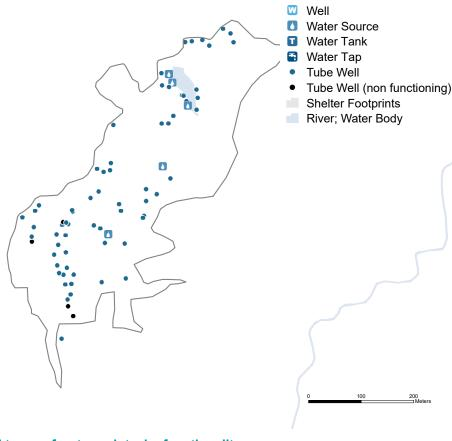
Key WASH Infrastructure

of latrines 173 (% functional): (83%)
% of safe latrines²: 85% # of handpumps (% functional): # of washrooms: 292





Access to Water



Three most commonly identified types of water points, by functionality

92%	Handpump/tubewell	79%	21%	
3%	Unimproved water source	50%	50%	Functional Non-functional
2%	Tapstand	100%	0%	Tron ranoachar

Key sectoral achievements

	Target	Previous Round	Current Round	Achievement
# of people per functional hand pump	max. 500 ³	228	150	
% of shelters within 200 metres of a functional hand pump ⁴	100%	100%	100%	

Targets based on WASH Sector Standards/Indicators for the Rohingya response, Sphere Minimum Standards/Indicators as well as Department of Public Health and Environment (DPHE) Minimum Standards/Indicators Minimum standard/indicator reached, 50-74% minimum standard/indicator reached, 10-20-75% minimum standard/indicator reached, 10-20-75% minimum standard/indicator reached

¹ REACH enumerators conducted a full sweep of all sites and camps (as per boundaries defined by ISCG) and used an Open Data Kit (ODK) form to log all key infrastructure observed during this sweep, with further details to be logged for WASH infrastructure. ² Safe refers to fully covered latrines (i.e. a latrine with four walls, a roof and a door) ³ This target is based on standards for the medium and long term (3 months +), for the immediate phase (0-3 months) it is 750 metres and for the medium phase (3-6 months) 500 metres.





WASH Site Profile - Chakmarkul





Sanitation



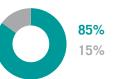
Latrine characteristics

% of functional/non-functional latrines

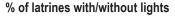


83% functional (non-full) latrines17% non-functional latrines

% of safe/unsafe latrines:



Safe (roof, door, wall)
Unsafe





Key sectoral achievements

	Target	Previous Round	Current Round	Achievement
# of people per functional (non-full) latrine	max. 50 ⁴	74	90	
# of people per safe latrine	N/A	443	87	N/A
% of shelters within 50 meters to a functional (nonfull) latrine	100%	91%	95%	
% of latrines that are at least 10 meters away from a water point	100%	87%	83%	

Targets based on WASH Sector Standards/Indicators for Rohingya response, Sphere Minimum Standards/Indicators as well as DPHE Minimum Standards/Indicators as

⁴This target is based on standards for the long term (6 months +), for the immediate phase (0-3 months) it is 100 and for the medium phase (3-6 months) 75.



