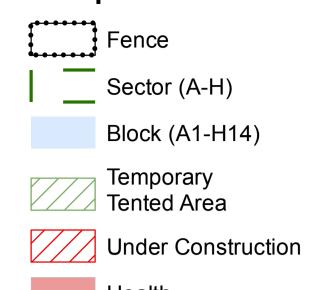

IRAQ - Erbil Governorate - Qushtapa Camp

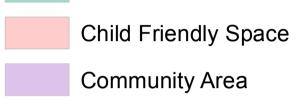
For Humanitarian Purposes Only **Production date: 21 August 2016**

General Infrastructure - 20 July 2016

Camp Infrastructure Fence













- Registration
- Community Area
- Borehole (4)
- Water Tank (1)
- Men's Wash Centre (9)
- Women's Wash Centre (7)
- Fuel Depot

GPS Coordinates (35.983841)

Thematic Data: 09/05/2016 - REACH Administrative boundaries: GADM Background imagery: 14/04/2014 DigitalGlobe Projection: WGS 1984 UTM Zone 38N

Contact : iraq@reach-initiative.org File: IRQ_Map_SyriaCrisis_Qushtapa_ 21Aug2016

Note: Data, designations and boundaries contained on this map are not warranted to be error-free and do not imply acceptance by the REACH partners, associates or donors mentioned on this map.



