

INTER SECTOR COORDINATION GROUP

WW

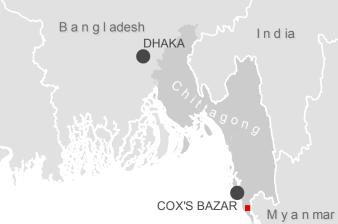
BANGLADESH - Rohingya Refugee Crisis - Cox's Bazar District Kutupalong Extension Site - Zone SS - Shelter Analysis - As of 6 October 2017

Key Figures:

496 Total number of shelters (6 October)

YY

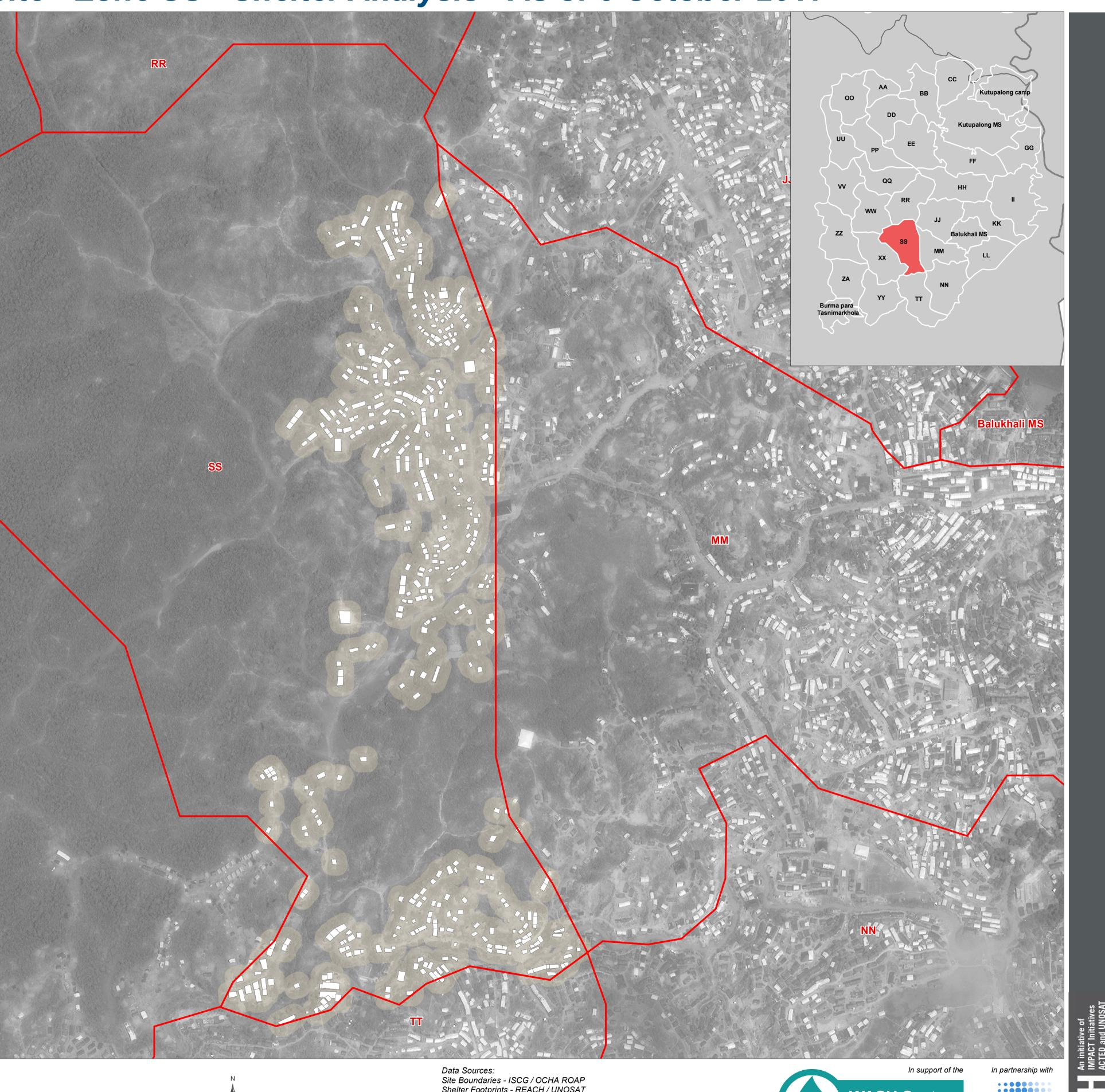
22 Average shelter size (sqm)

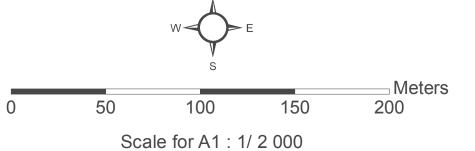




Sector Boundary (as of 2 October) Shelter Footprints (as of 6 October) Settled Area (approximate)

XX





Data Sources: Site Boundaries - ISCG / OCHA ROAP Shelter Footprints - REACH / UNOSAT Satellite Imagery: WorldView-3 from 6 October 2017 Copyright: ©2017 DigitalGlobe Source: US Department of State, Humanitarian Information Unit, NextView License.

Coordinate System: WGS 1984 UTM Zone 46N Projection: Transverse Mercator *File: reach_bgd_map_coxsbazar_Kutupalong_ZoneSS_shelter_11102017_a1*

Note: Data, designations and boundaries contained on this map are not warranted to be error-free and do not imply acceptance by the REACH partners, associates or donors mentioned on this map.

For Humanitarian Purposes Only Production date 11 October 2017



and Civil Protection

