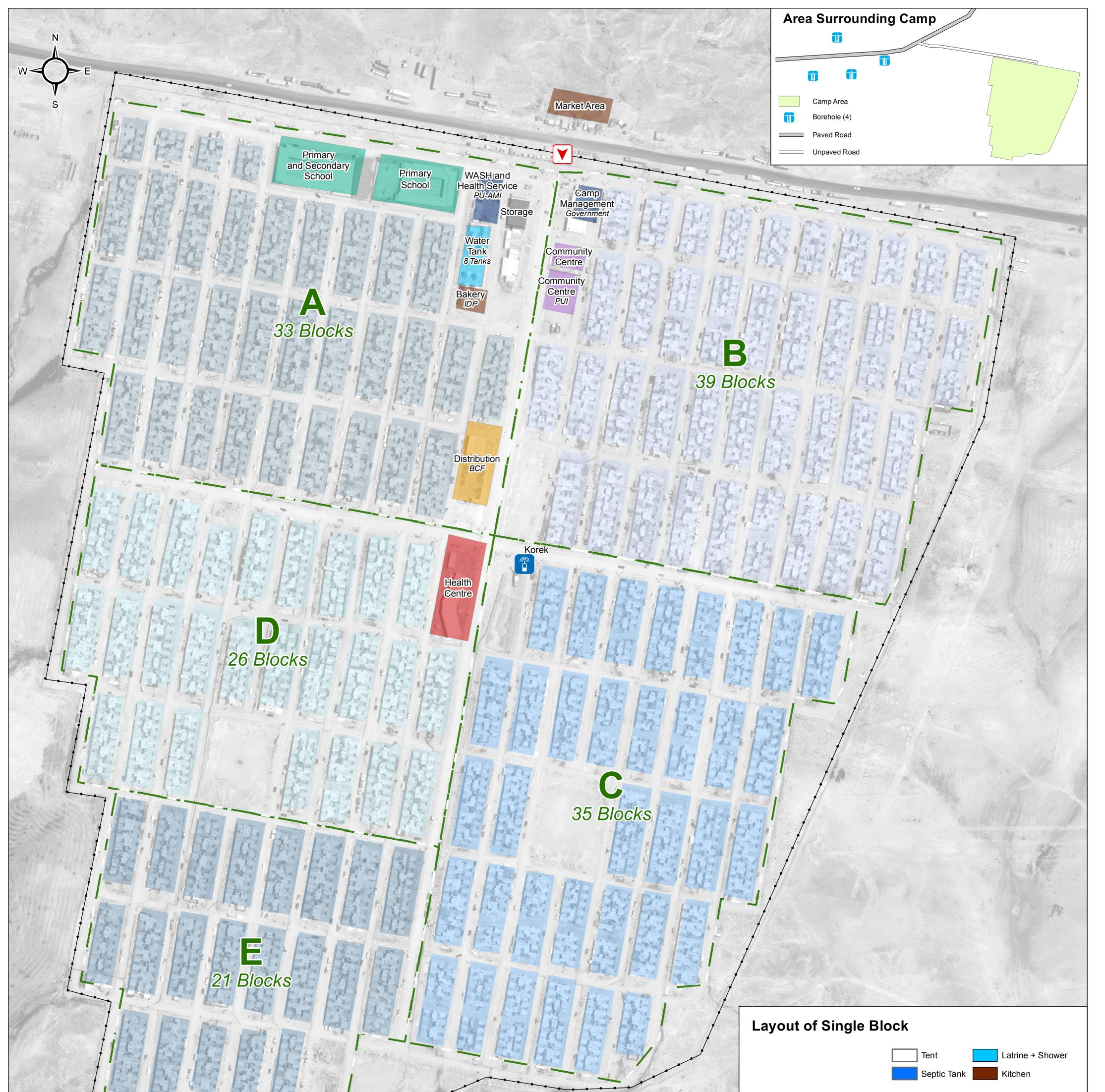
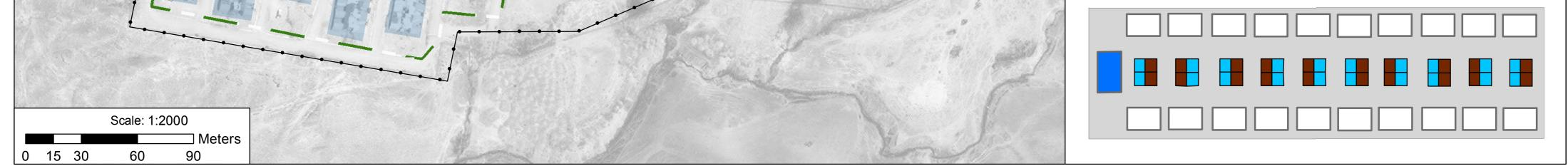


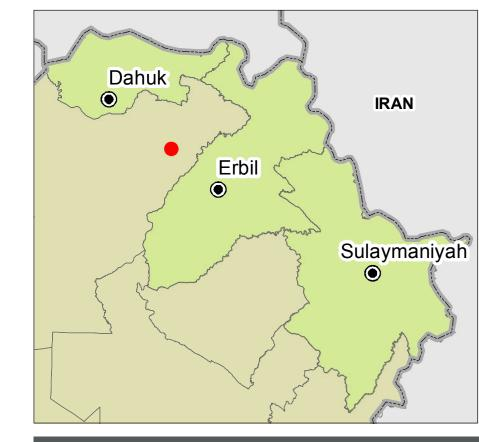
IRAQ - Bardarash

For Humanitarian Purposes Only Production date: 23 November 2016

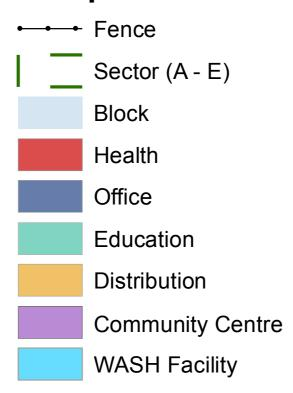
General Infrastructure - Updated 22 August 2016







Camp Infrastructure



Service Storage Entrance

Network Tower

GPS Coordinates of Camp Location: Longitude: 43° 33' 57.89" E (43.566081) Latitude: 36° 29' 40.524" N (36.49459)

Data sources: Camp Infrastructure: 22 August 2016, REACH Initiative Background imagery : 05/08/2016 DigitalGlobe Coordinate System: WGS 1984 UTM Zone 38N

Contact : iraq@reach-initiative.org

File: IRQ_Map_IDP_Bardarash_23Nov2016

Note: Data, designations and boundaries contained on this map are not warranted to be error-free and do not imply acceptance by the REACH partners, associated, donors mentioned on this map.

