CAMP COORDINATION

Camp Infrastructure



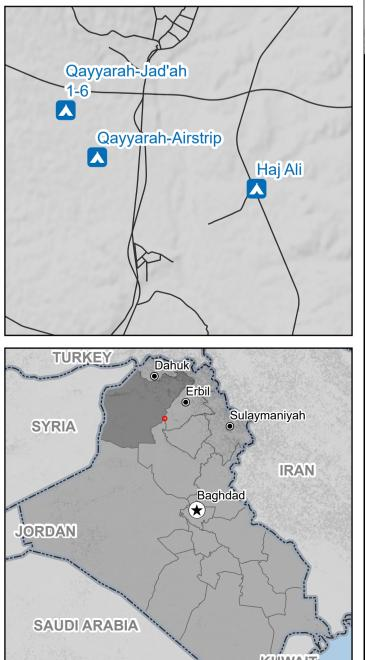
Thematic Data: 4/02/2019 - REACH Administrative boundaries: GADM, OCHA

Satellite Imagery: WorldView-3 from 25/05/2018

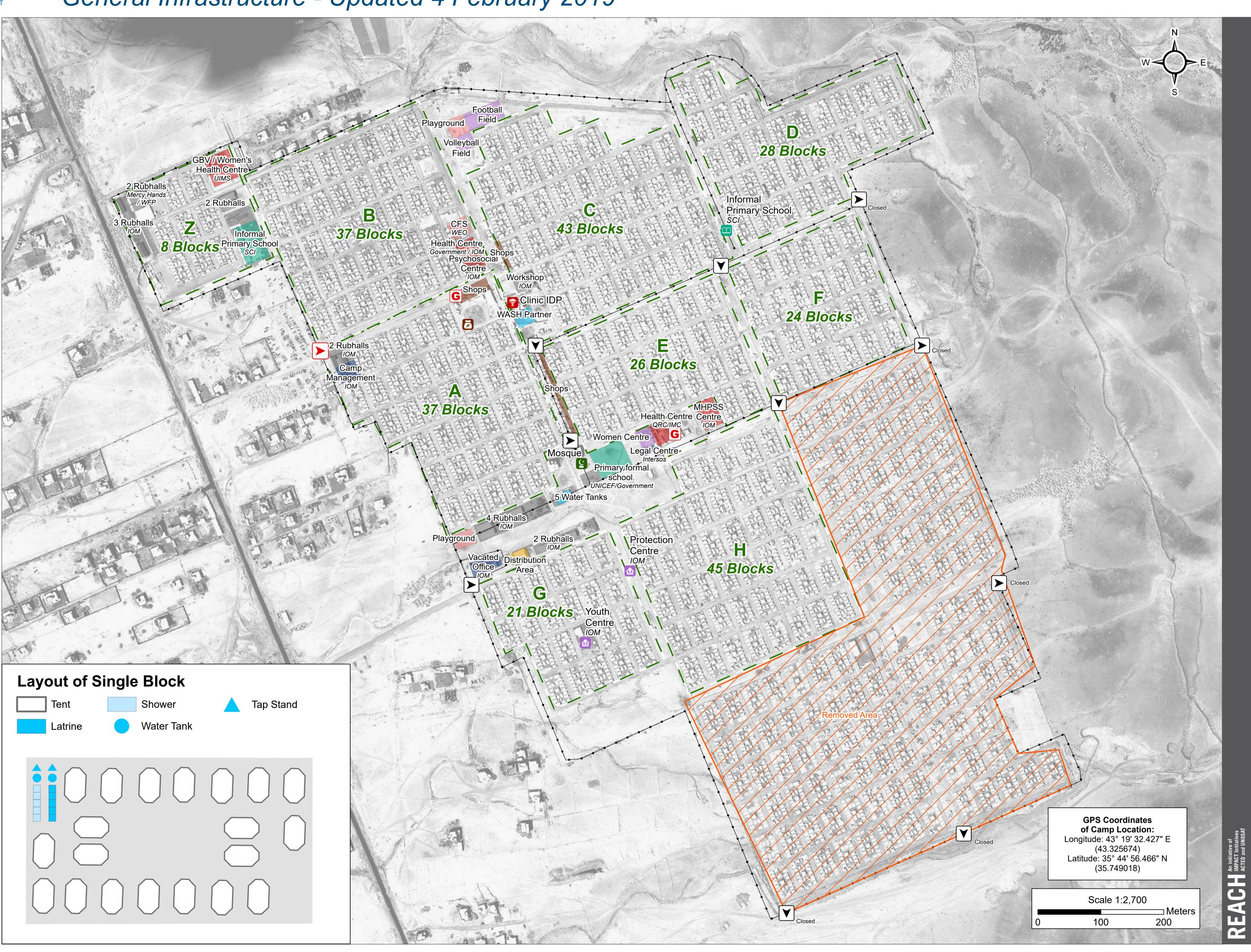
Copyright: ©2018, DigitalGlobe, Inc Source: US Department of State, Humanitarian Information Unit, NextView License

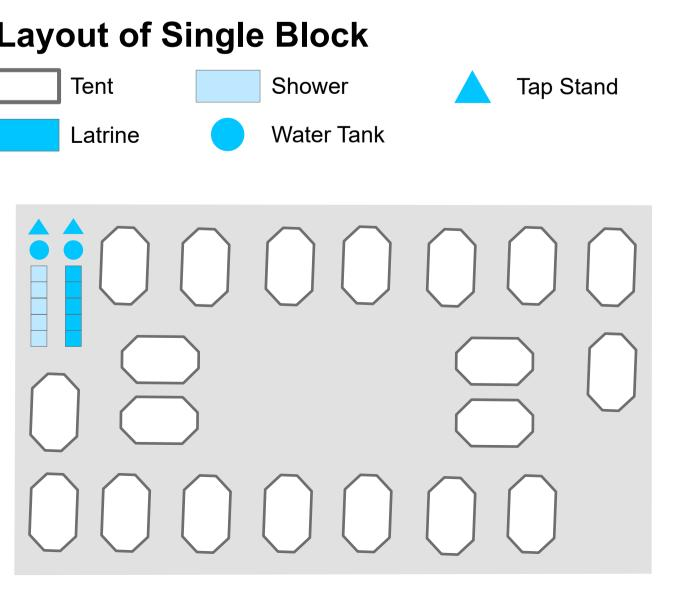
Projection: WGS 1984 UTM Zone 38N Contact : iraq@reach-initiative.org File: IRQ_Map_IDP_HajjAli_7Apr2019

Note: Data, designations and boundaries contained on this map are not warranted to be error-free and do not imply acceptance by the REACH partners, associates or donors mentioned on this map.



IRAQ - Hajj Ali Camp General Infrastructure - Updated 4 February 2019





For Humanitarian Purposes Only Production date : 9 April 2019