Dalxiska IDP Settlements Profile

Kismayo, Lower Juba, Somalia

Summary

Education

Shelter/ NFIs

Food

Health

CCCM

Water &

Sanitation

Nutrition

Dalxiska formed as an informal settlement conglomeration on the outskirts of Kismayo town, Lower Juba. Following the announcement of the planned closing of the Dadaab camp in Kenya, Kismayo is one of the areas in Somalia that is expecting an influx of returnees. Dalxiska was opened officially in the year 2013 following the governments initiative to relocate all IDPs that were settling with the host settlements in Kismayo. Most of the people living in this settlement originated from Lower and Middle Jubba although there are also few returnees and refugees who are currently settling.

This factsheet presents an overview of the 33 settlements located in Dalxiska in Kismayo district. The objective of the assessment support multi-sectoral and areabased approaches to intervention in IDP settlements, through needs assessments and facility mapping, development of community information and coordination structures, and qualitative information on community needs. communication and demographics.

Findings are based on primary data collection through household surveys conducted between the 1st and the 9th of November, 2016. Additional data from a facility mapping in the area, conducted between the 26th September and 1st October 2016, has been used to complement data from the household surveys. Data is statistically representative of the population in the 33 assessed IDP settlements with a confidence of 90% and a margin of error of +/- 5%.

% of children aged 5-17 enrolled in school

% of HH reporting any damage to shelter

% of HH reporting an acceptable food consumption score

% of HH with access to at least one 20L Jerry can in good condition

% of HH that have reported to be registered in the settlement³

% of girls age 1-3 with acceptable MUAC⁴ rating ≥ 12.5 cm

% of boys age 1-3 with acceptable MUAC rating ≥ 12.5 cm

% of HH reporting low or negative coping strategies

% of HH reporting hand washing with soap or ash

% of HH within 50m of a functioning latrine

Assessment Overview

Estimated Population: 11048 1817 **Settlements Households: Number of Settlements** 33 Assessed:

Priority Concerns

Top 3 priority needs reported by households

Food	97%
Shelter	94%
Water	76%

^{*} Households could choose multiple answers

Demographics

54% male / 46% female / 66% children aged 0-17

% of schools² that meet minimum teacher to student criteria of 1:45 (1 teacher to every 45 students)

% of HH with children aged 6 months to 15 years that have received BCG and Measles vaccinations

% of HH with children aged 6 months to 15 years that have received Polio and DTP vaccinations

% of male and female in respective age

•	1%	- 1	Over 60	T	1%	
	15%		18-59		16%	
	8%		13-17	1	5%	
Å	14%		5-12		11%	
T.	16%		0-4		12%	

Location Map



⅓ Displacement

IDPs	94%
Returnees	5%
Foreign Displaced	1%

^{*} Household displaced from another country

% of households reporting the following

IDPs	94%
Returnees	5%
Foreign Displaced	1%
* I lawaahald dianlaaad fuuus anathau a	

including refugees and economically displaced

Target

100%

100%

100%

100%

100%

100%

100%

100%

min 30m²

0%

Current

Situation

43%

14%

55%

33%

49%

30%

30%

32%

26%

91%

59%

49%

125m²

14%

Primary reported pull factors for arriving in the settlement, by profile:* No Conflict (87%)

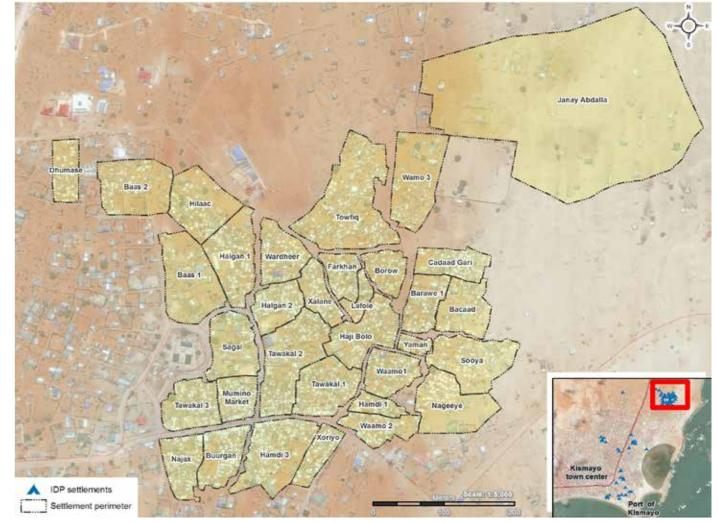
* Capital city

e=10%

**25%

[International bo

Dalxiska Settlement Map



IDPs

by profile:

Returnees

Area of Origins

2 Availability of Aid (7%) Return Package Available (41%) 3 Availability of Work/Income (4%) Original Area of Origin (16%) Primary reported push factors for arriving in the settlement, by profile:* Returnees Conflict in the Surrounding (45%) Desire to Return (39%) Conflict in the Community (37%) Return Package Available (28%) 3 Drought (14%) Lack of Livelihood Opportunities (21%) ' Households could select multiple answers Most reported date of arrival, Of the assessed households that

Nov - 15

Foreign Displaced Nov - 15

1) Targets are based on minimum Sphere or UNHCR standards. 🍨 Target reached , 🍨 Target more than 50% reached, 🍨 Target less than 50% or not at all reached. 2) Schools within 1km from the settlement 3) Households were registered with Community Leader (97%), Local Government (43%), UN body (34%), or NGO (1%) 4) Middle-Upper Arm Circumference

Average area per HH

to settle elswhere in Kismayo.

have returned to Somalia, 84% plan

to remain in the current settlement in

the near future, while 7% are looking

Returnees

No Conflict (67%)

Kismayo IDP Settlement Assessment: Dalxiska, November 2016

Vulnerabilities

% of households reporting the following

members.	
Pregnant/Lactating Women	50%
Disabled or Chronically ill	8%
Sick Children	6%
Psychologically Stressed	4%
Unaccompanied/Separated Children	1%
Female Main Income Generator	24%

Food Security/Livelihoods Shelter

% of households reporting a change in food spending per week since previous month:

Increase	7%
Decrease	34%
No Change	59%
Average food spending per	10 USD

3 primary livelihood sources in the past year:

- Day Labour
- Humanitarian Assistance
- 3 None

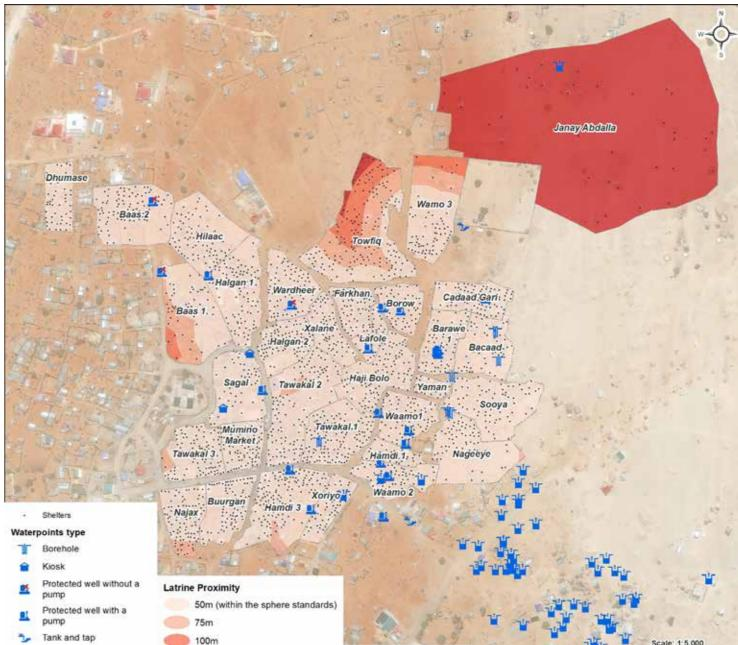
% of reported shelter types:

6
6
6
6
6

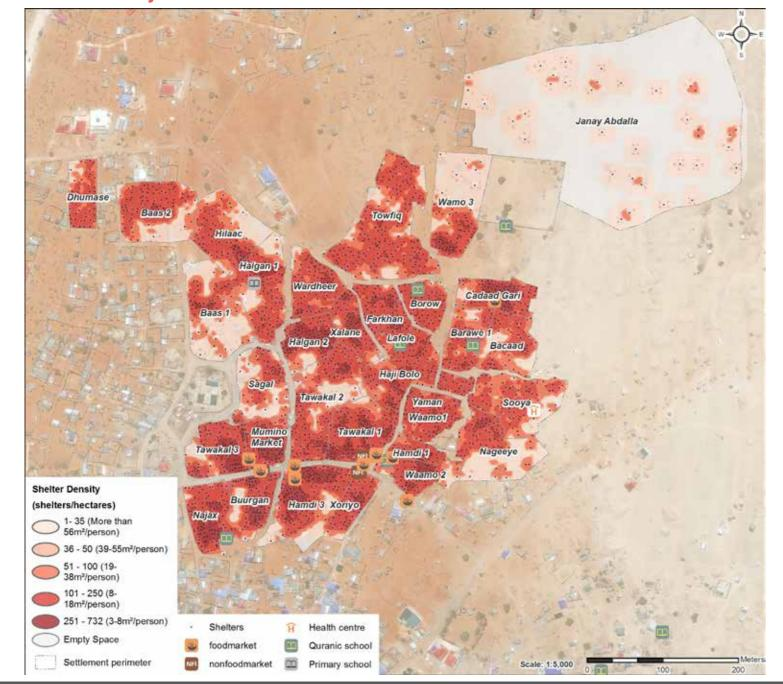
Primary shelter materials:

Floor	Earth (52%)
Main Structure	Metal (68%)
Wall & Roof	Iron Sheet (61%)

Latrine & Water Access



Shelter Density & Access to Services



Education

Unprotected well

In Dalxiska, 6 quranic and 1 primary schools are operational.

Average reported drop-out rate during the past school year:

Boys	23%
Girls	13%

Health

More than 100m

19 functioning health facilities are available within 5 km of the households in Dalxiska. The following types of health facilities are available:

Health	Centre
Hospita	al
PCU	

MCH

58% 26% 11% 5%

Settlement perimeter

****** Water & Sanitation

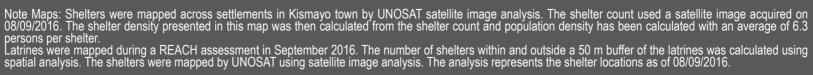
31 water points are located inside Dalxiska. The 3 most common water sources as reported by households are:

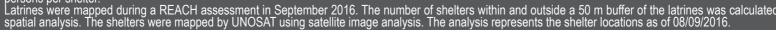
- Protected Well, Pump (52%)
- Borehole (19%)
- Unprotected Well (13%)

% of reported latrine types by households Communal Private 3% No Latrines 6%

Average number of people per latrine: 29











For Humanitarian Purpose Only Draf/Work in Progress Production date: 14 December 2016

