

# **Bimonthly profile - Ajuong Thok camp** Northern Unity, South Sudan November - December 2018

Camp management: Manager/Focal point: Franklin Mubezi Email: Registration actor:

cm.unity@drc-ssudan.org **UNHCR** 

### **Summary**

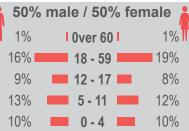
This profile provides a bimonthly overview of the humanitarian situation in Ajuong Thok camp, including general infrastructure, WASH infrastructure and water access. Information on the camp overview and demographics was provided by UNHCR, while NGOs provided information on services. REACH collected GPS data points between 1 July and 25 August, 2018 to create the maps. A profile for Pamir accompanies this profile

# Camp overview<sup>1</sup>

# of individuals: 37,484 # of households: 8,480 **Date opened:** 30/03/2013 Ongoing extension: yes Planned capacity

(individuals): 55,000

## **Demographics<sup>2</sup>**

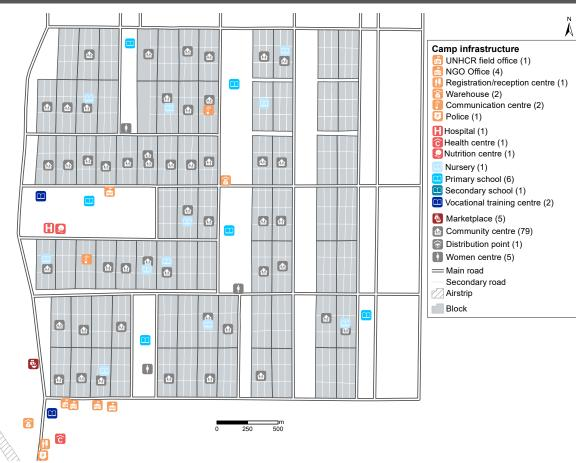




# Ajuong Thok general infrastructure



Who is doing what?							
SECTOR	AGENCY						
CCCM	DRC						
Education	LWF						
Health, Nutrition & Hygiene	AHA						
FSL	DRC						
Logistics	AAHI						
NFI	DRC						
Media	Internews						
Protection (SGBV)	IRC						
Protection (Child)	LWF						
Protection (General)	HDC						
Shelter	DRC						
Food, Water &	SP						
Sanitation							
Information	REACH						
Management							

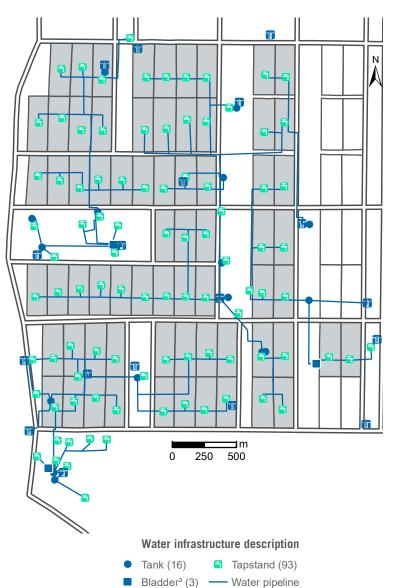


# **Monthly feature of services**

Structure	Run by	Main activities	Beneficiaries		
Women and Girls Wellness Centre	IRC	Case management and psychosocial support, adolescent girls learning sessions and GBV community outreach activities	Women and girls, including SGBV survivors, vulnerable women and adolescent girls		
Child Friendly Space	LWF	Early Development Centre services, pre-school education, child friendly space, youth recreation activities	Children and youth aged 3-17 years		
Livelihood Learning Centre IRC		Comprehensive agricultural interventions, support to rural financial services, space for community meetings, start-up kits for women and youth	Women, youth and adult community members		
Programme Site	IRC	Feedback and response mechanisms about IRC programmes, facilitation of stakeholders reference group meetings, community dialogues	Diverse community members; including women, youth and community leaders		
Nutrition Centre	AHA	Targeted supplementary feeding programme, outpatient therapeutic feeding programme, stabilization centre, blanket supplementary feeding programme and regular screening for new arrivals	Children under five (6-59 months) and pregnant or lactating women		
Health Centre	AHA	OPD, IPD, laboratory, pharmacy, reproductive health, EPI, referral, community based programme, public health, mental health, TB HIV, dental care, minor surgery and health training school at Hakima. AHA also operates an outreach centre (health post) in block 37	Refugees and host community		
School	LWF	Primary and secondary education, ICT, alternatives education systems and English course	Children and adults		

# **Camp profile - Ajoung Thok**

### Water infrastructure



### Water access



### Water access description

Shelter situated within 200 meters of a tapstand 95%

Shelter situated further than 200 meters from a tapstand 5%

% of shelters situated more than 200 meters from a tapstand per zone

Zone	Zone	Zone	Zone	Zone	Zone	Zone	Zone	Zone
G	Н	1	F	D	Е	K	В	C
3%	9%	3%	5%	6%	7%	5%	3%	6%
Shelter analysis: UNOSAT (April/May, 2018)								

### **Key Acronyms**

CCCM Camp Coordination and Camp Management

Borehole (18)

CFS Child Friendly Space

ERD Economic Recovery and Development
FSL Food Security and Livelihoods
GPS Global Positioning System

HDC Humanitarian Development Consortium

NFI Non-Food Items

SGBV Sexual and Gender-based Violence WASH Water, Sanitation and Hygiene

#### **Footnotes**

- 1 Camp overview data provided by UNHCR Jamjang Sub Office, Nov 2018
- 2 Demographics data provided by UNHCR Jamjang Sub Office, Nov 2018
- 3 Bladder: resistant, flexible, and mobile water container used in the camps to store water
- 4 Water distribution point is defined here as a tap stand or hand pump



