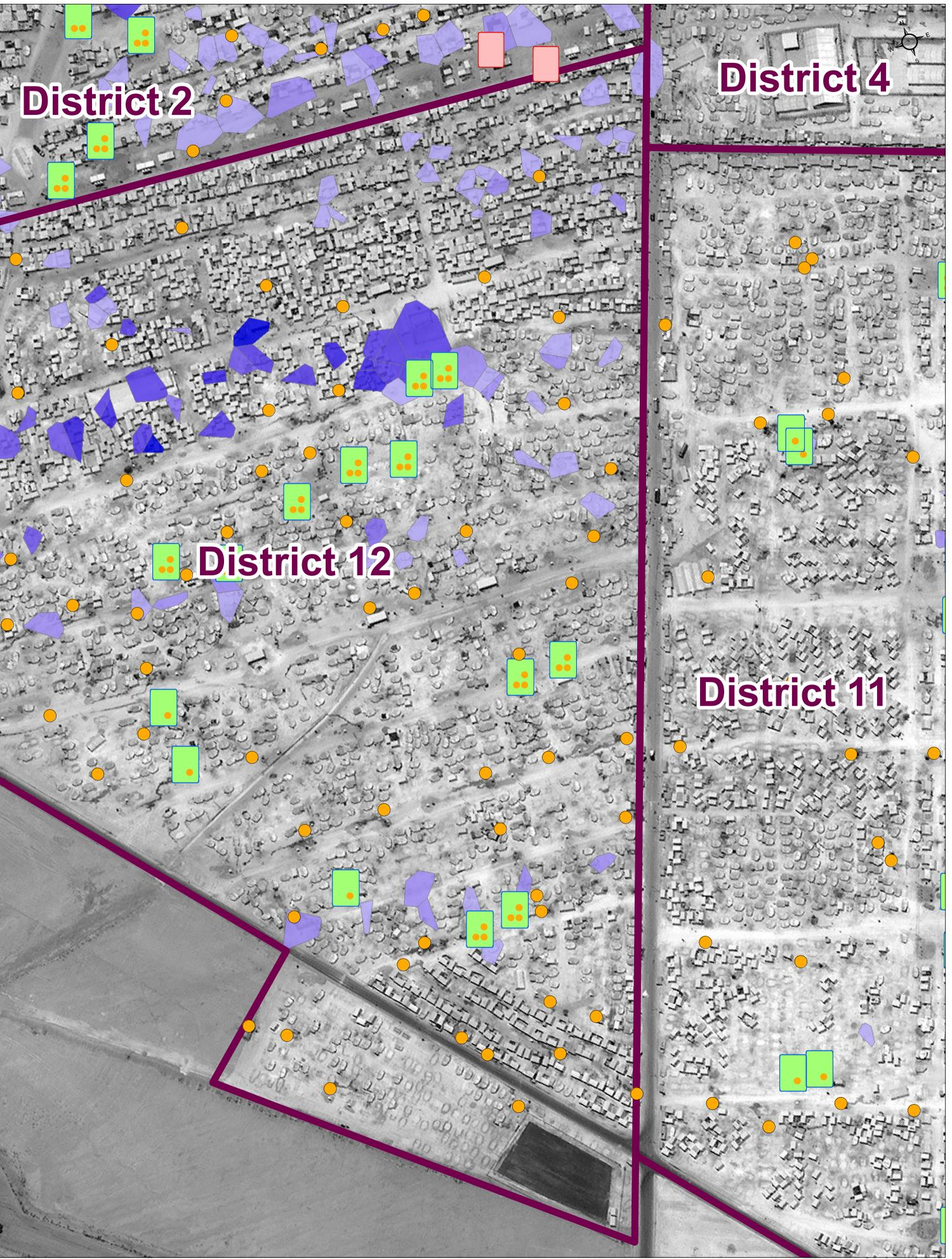
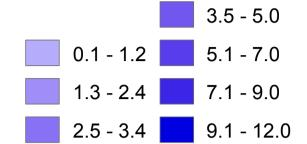
Unicef Cataari Camp Public - Private Water Storage Capacity - 07/07/2013

4

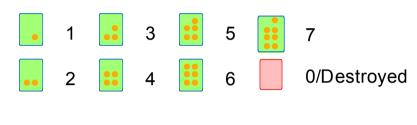


Production Date: 24/07/2013 Draft version - work in progress For Humanitarian Relief Purposes Only

Private water storage m³ Water storage capacity per household



Public water storage m³ Number of water tanks (2m³) per WASH centre



Water Points 2m³

Projection: WGS 1984 UTM Zone 37N Thematic data: ACTED / REACH - last update June 2013 Satellite Imagery: 16/05/2013 by Digitalglobe Contact: reach.mapping@impact-initiatives.org

Note: Data, designations and boundaries contained on this map are not warranted to be error-free and do not imply acceptance by the REACH partners, associates or donors mentioned on this map.

20 40 120 80

Public water storage data displayed on this map is from a WASH Camp Sweep conducted by the REACH assessment team from 01 July to 07 July, Private water storage data displayed on this map is from a Camp Sweep conducted by the REACH assessment team from 20 May to 30 May