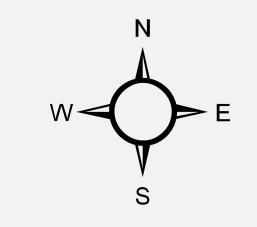
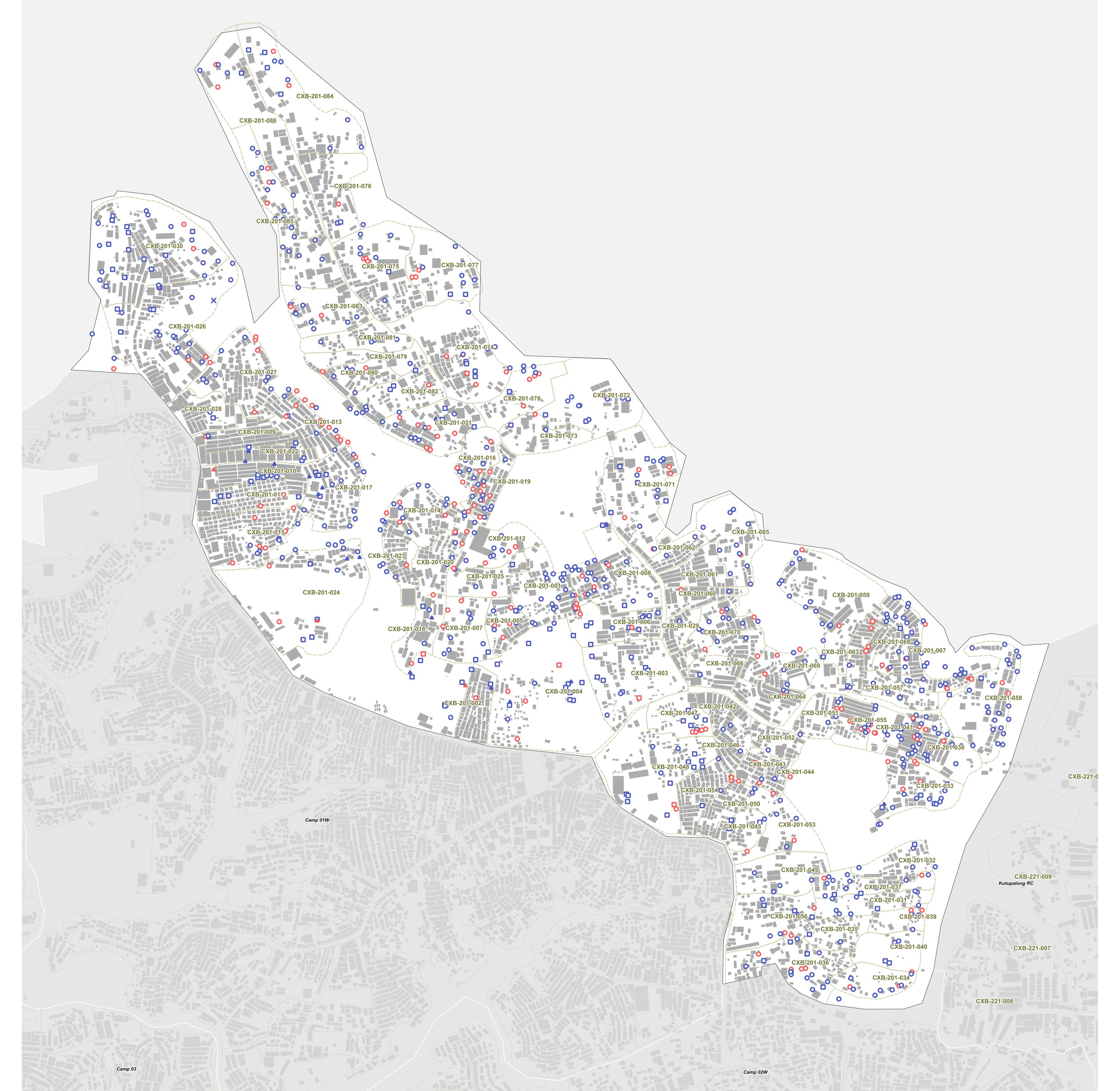
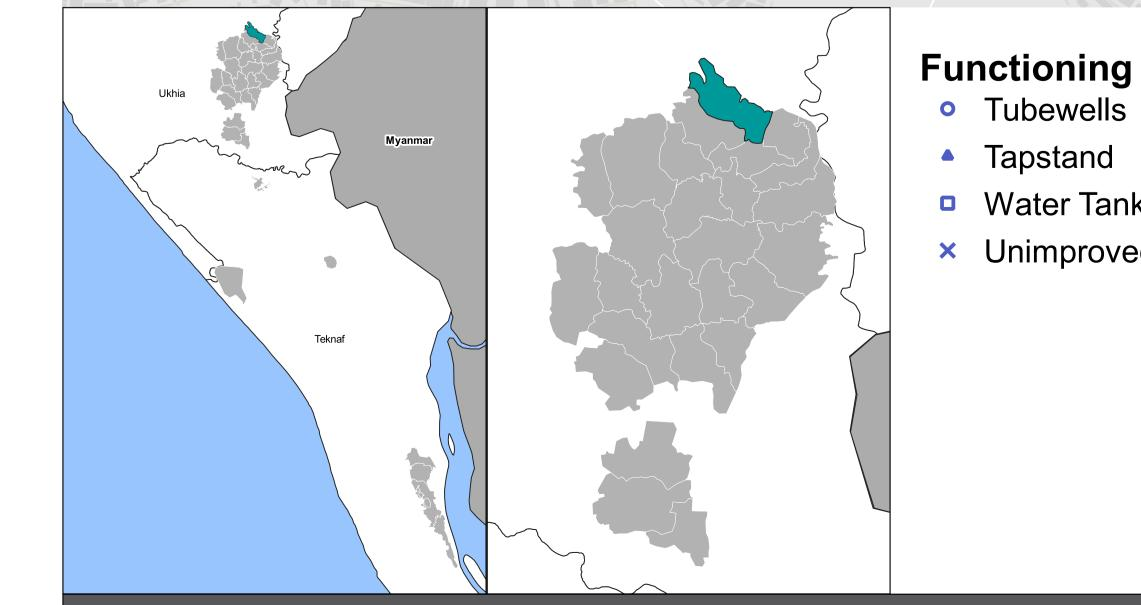
ISCG INTER SECTOR COORDINATION GROUP BANGLADESH - Rohingya Refugee Crisis - Cox's Bazar District Camp 01E - Functioning and non functioning water structures - August 2018

For Humanitarian Purposes Only Production date:10.09.2018





200 m 100 150 50



Non Functioning

• Tubewell

Tapstand

Water Tank

- Tubewells
- Tapstand
- Water Tank
- × Unimproved Water Sources
- Boundaries Camps Mahjee blocks Shelters

In support of the



Data Sources: Camp Infrastructure - REACH Shelter Footprints - OSM Camp / Majhee / Admin Boundaries - ISCG / IOM / OCHA

Coordinate System: WGS 1984 UTM Zone 46N Projection: Transverse Mercator Contact: reach.mapping@impact-initiatives.org

Note: Data, designations and boundaries contained on this map are not warranted to be error-free and do not imply acceptance by the REACH partners, associated, donors mentioned on this map.



