## WASH Site Profile - Jadimura

Teknaf, Cox's Bazar, Bangladesh (May 2018) GPS Coordinates: 20.9381, 92.2602



#### Site Overview **Key WASH Infrastructure** This profile provides an overview # of individuals: 25,274 # of latrines: 482 of water, sanitation and hygiene (% functional and infrastructure within safe<sup>2</sup>): # of households: 5.700 (82%) Jadimura in Teknaf, Cox's Bazar. # of improved Primary data for the sixth round water sources:3 94 was collected between 22 April -# of shelters: 808 12 May 2018.1 Findings should be (% functional): (88%) # of individuals considered indicative only. The full 224 # of washrooms: camp dataset is available on HDX. per shelter: 31.3



### Water Access

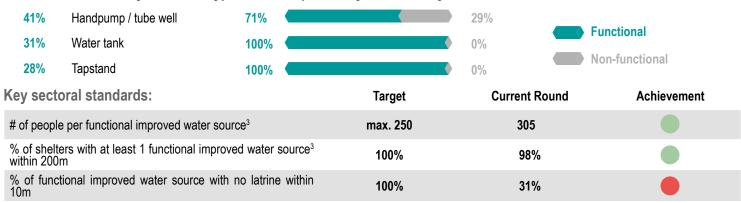
WASH Sector

Summary

(WASH)

Cox's Bazar

Three most commonly identified types of water points, by functionality:



Sanitation

#### Latrine characteristics:

Functionality and safety		nality		
	(non-full) and safe <sup>2</sup> onal and / or unsafe	94% 6%	Functional (non-full) Non-functional	
Safety	Lighting			
84% Safe <sup>2</sup> 16% Unsafe		<b>0%</b> 100%	With lights Without lights	
Key sectoral standards:	Ta	arget	Current Round	Achievement
# of people per functional (non-full) and	safe latrine <sup>2</sup> ma	ax. 20	64	
# of people per functional (non-full) latrine		ax. 20	56	
# of people per safe latrine <sup>2</sup>		ax. 20	62	
$\%$ of shelters with at least one functional and safe latrine $^2$ block within 50m $$		00%	89%	

Targets based on long term WASH Sector Standards / Indicators for the Rohingya response, Sphere Minimum Standards as well as Department of Public Health and Environment (DPHE) Minimum Standards. Minimum standard/indicator reached, 975-99% of the minimum standard reached, or within 25% of minimum standard reached, • 50-74% of the minimum standard reached, or within 26-50% of minimum standard reached, • Less than 50% of minimum standard reached, or within greater than 50% of minimum standard reached.

1 REACH enumerators conducted a full sweep of all sites and camps (as per boundaries defined by ISCG) and used a Kobo form to log all key infrastructure observed during this sweep. 'Safe' refers to fully covered latrines (i.e. a latrine with four walls, a roof and a lockable door).

3. This includes handpumps / tubewells, tapstands and water tanks



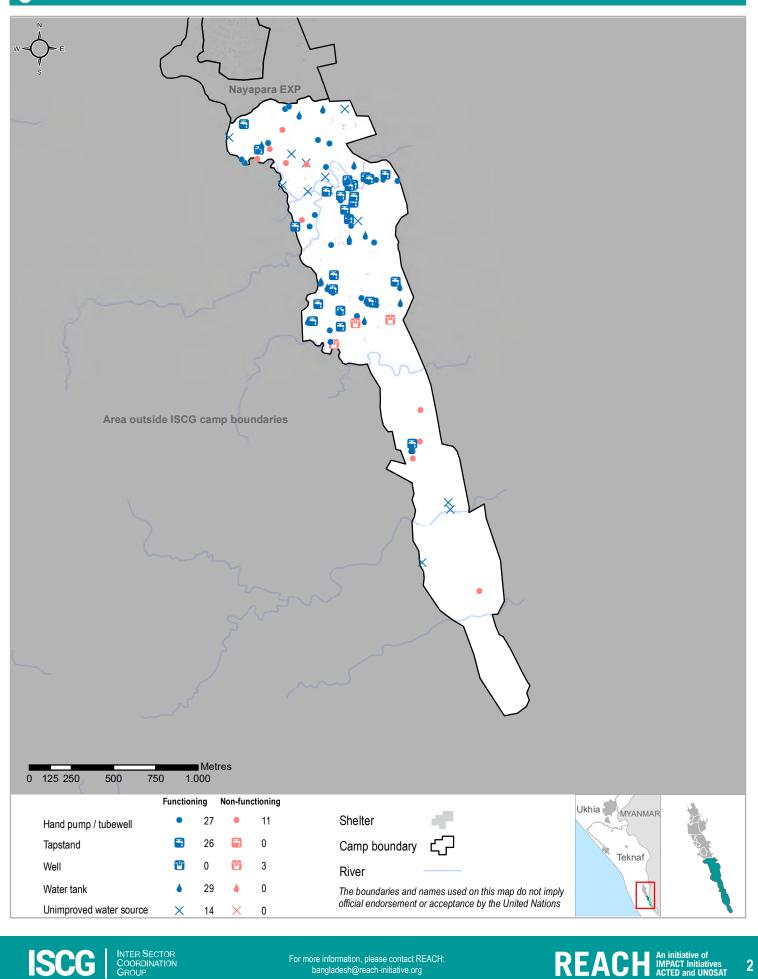
For more information, please contact REACH: bangladesh@reach-initiative.org







Water Access



**ISCG** 

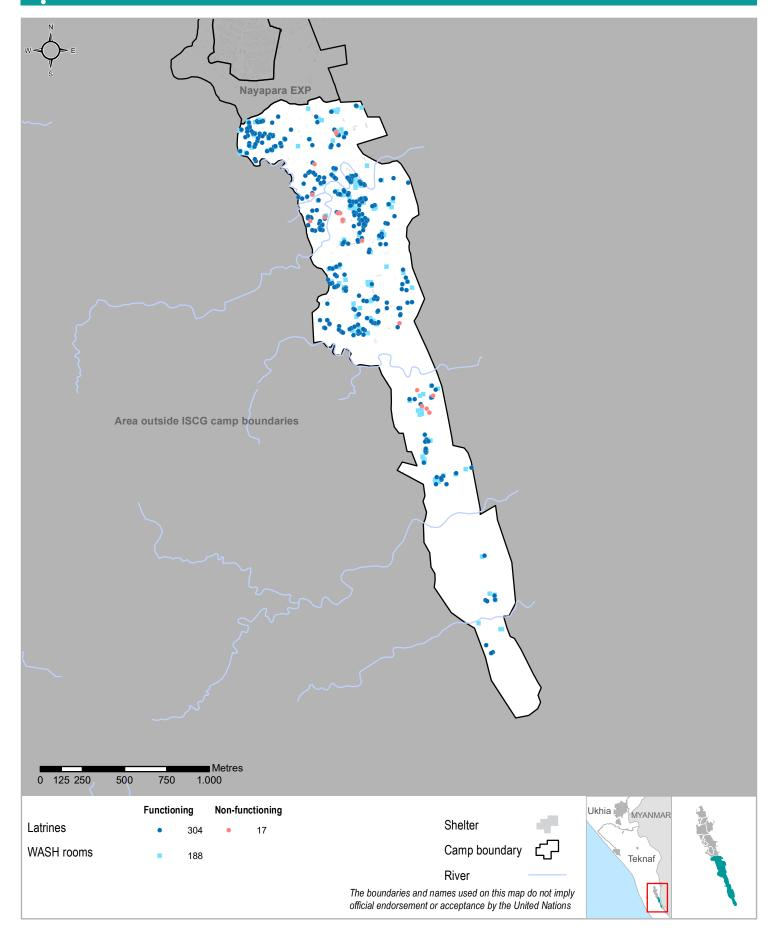
For more information, please contact REACH: bangladesh@reach-initiative.org

# REACH An initiative of IMPACT Initiatives ACTED and UNOSAT





Sanitation



For more information, please contact REACH: bangladesh@reach-initiative.org

3