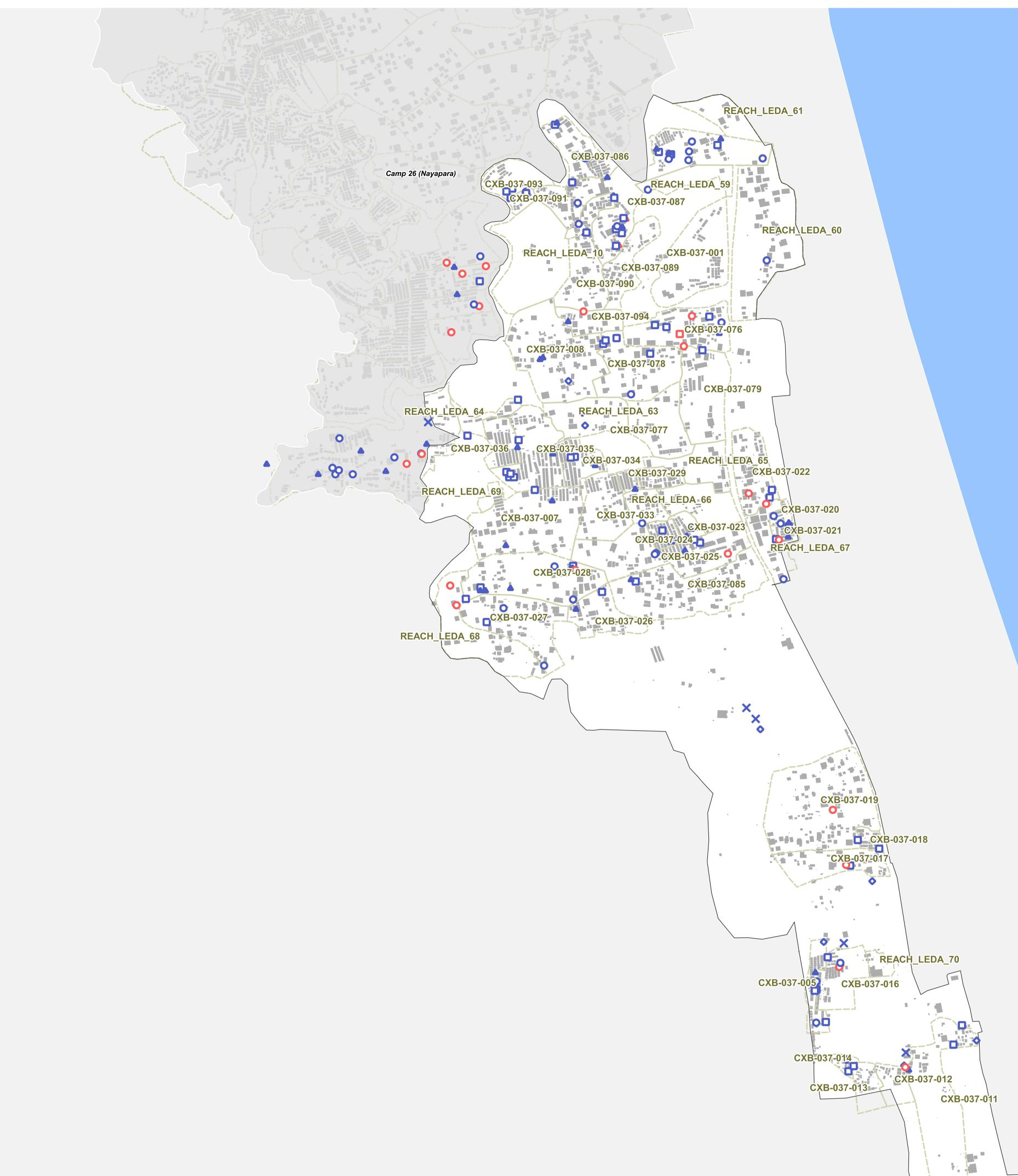
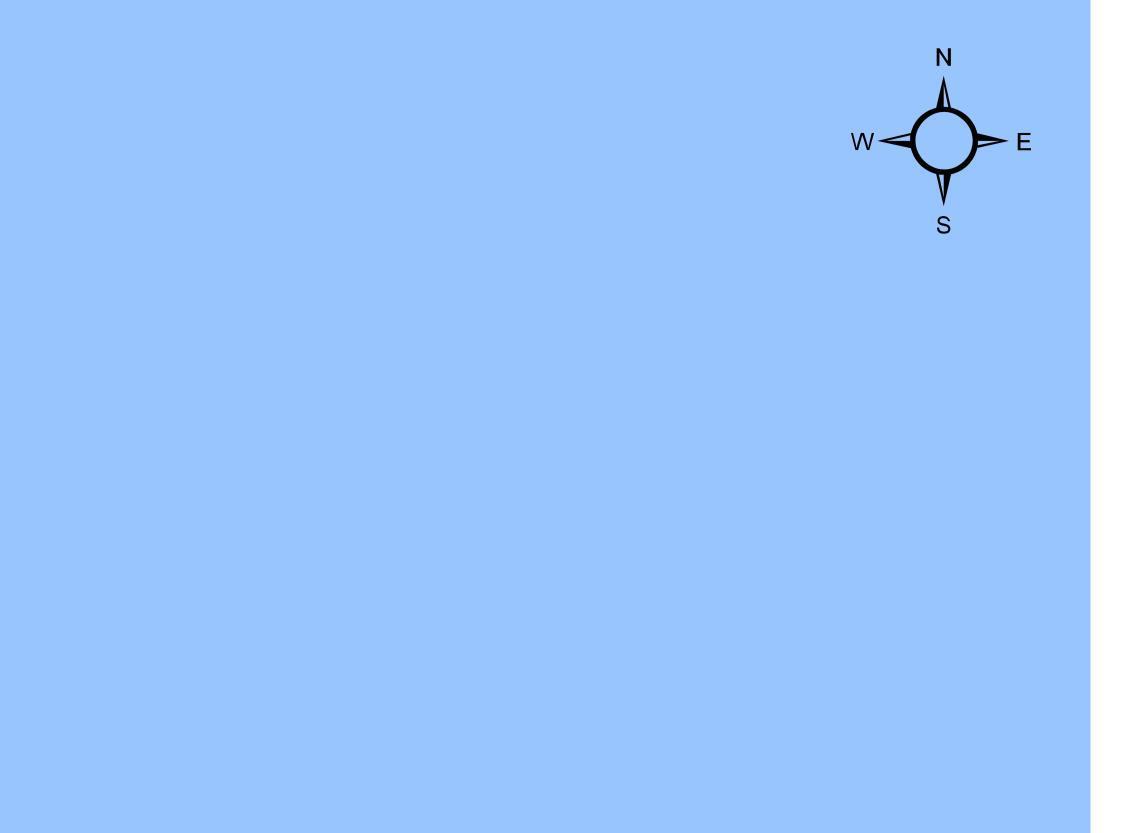


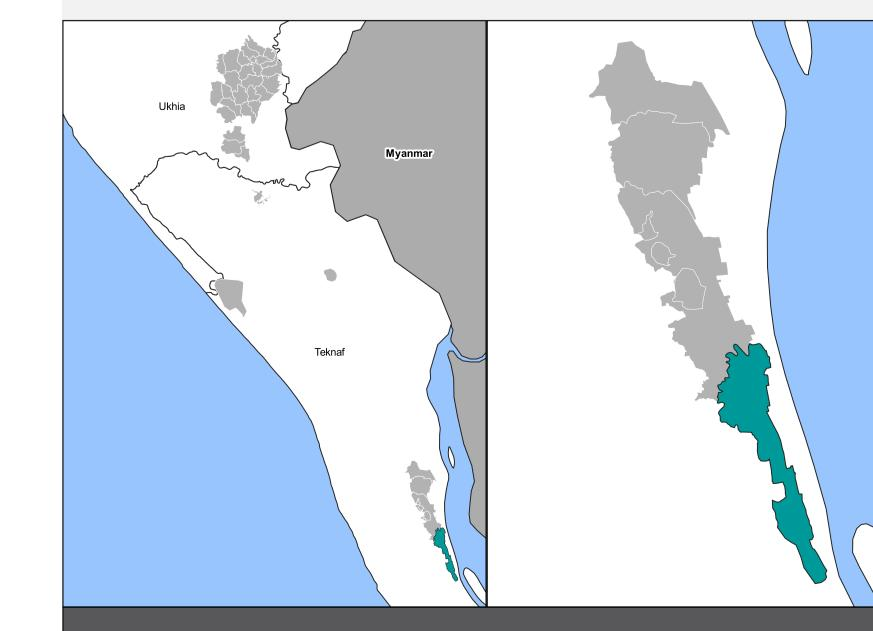
For Humanitarian Purposes Only Production date:01.11.2018











Functioning

- Tubewells
- Tapstand
- Water Tank
- Protected / Spring
- × Unimproved Water Sources
- Boundaries
 Camps
 Mahjee blocks
 Shelters

Non Functioning

Tubewell

Tapstand

Water Tank

Data Sources: Camp Infrastructure - REACH Shelter Footprints - OSM Camp / Majhee / Admin Boundaries - ISCG / IOM / OCHA

Coordinate System: WGS 1984 UTM Zone 46N Projection: Transverse Mercator Contact: reach.mapping@impact-initiatives.org

Note: Data, designations and boundaries contained on this map are not warranted to be error-free and do not imply acceptance by the REACH partners, associated, donors mentioned on this map.







