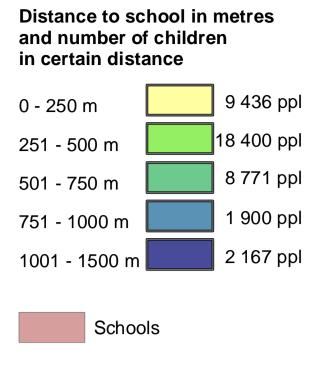
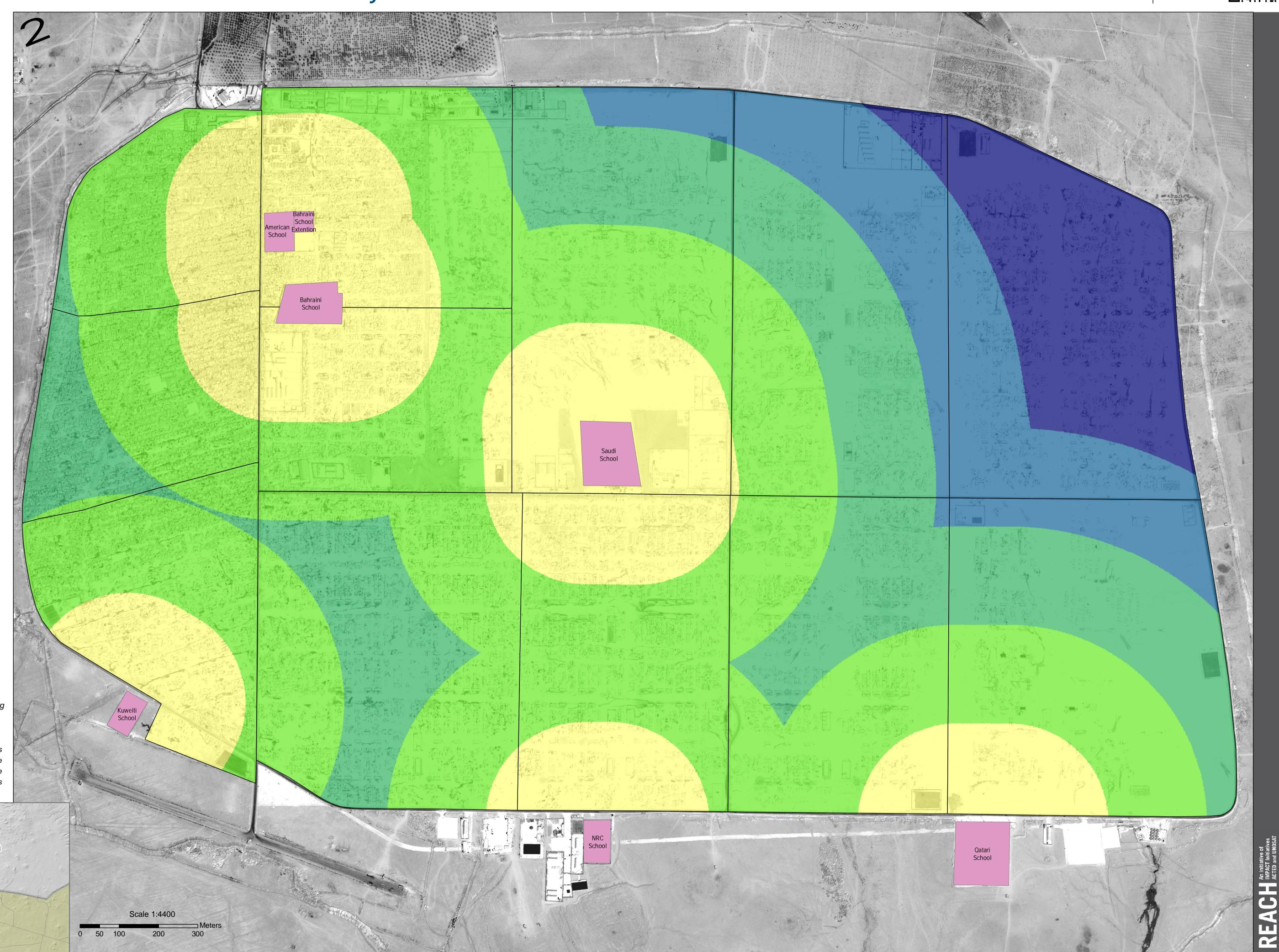


JORDAN - Al Za'atari Refugee Camp Distance to school - 12 February 2014





Thematic data: REACH

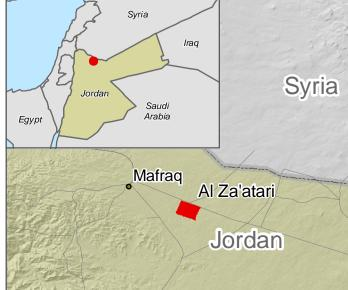
Satellite Acquisition Date: 13/10/2013 by Digitalglobe Provided by: UNOSAT

Projection: WGS 1984 UTM Zone 37N

File: JOR_Zaatari_EDU_SchoolDistance _12FEB2014_A1

Contact: reach.mena@impact-initiatives.org

Note: Data, designations and boundaries contained on this map are not warranted to be error-free and do not imply acceptance by the REACH partners, associates or donors mentioned on this map.



For Humanitarian Purposes Only Production Date: 12 Feb 2014

For more information scan to visit the Open Street Map Portal

