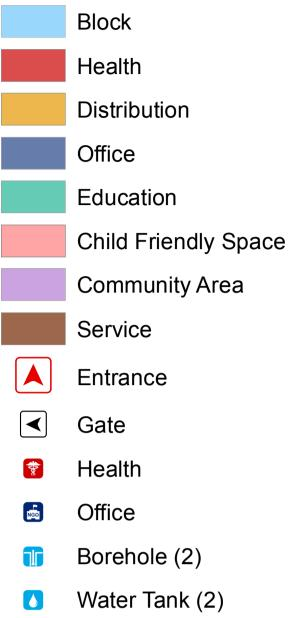
CAMP COORDINATION AND CAMP MANAGEMENT

Camp Infrastructure Fence Sector (A - N)



Tap Stand (51)

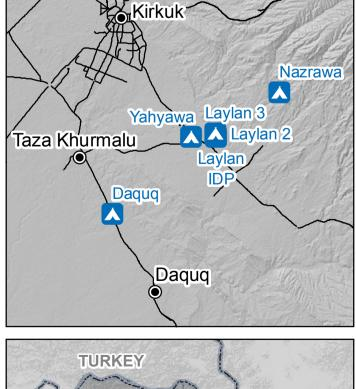
GPS Coordinates of Camp Location: Longitude: 44° 31' 45.155" E (44.529210) Latitude: 35° 19' 46.463" N (35.329573)

Thematic Data: - 31/01/2018 REACH Administrative boundaries: GADM

Satellite Imagery: Pleiades from 29/07/2016 Copyright: CNES Source: Airbus DS

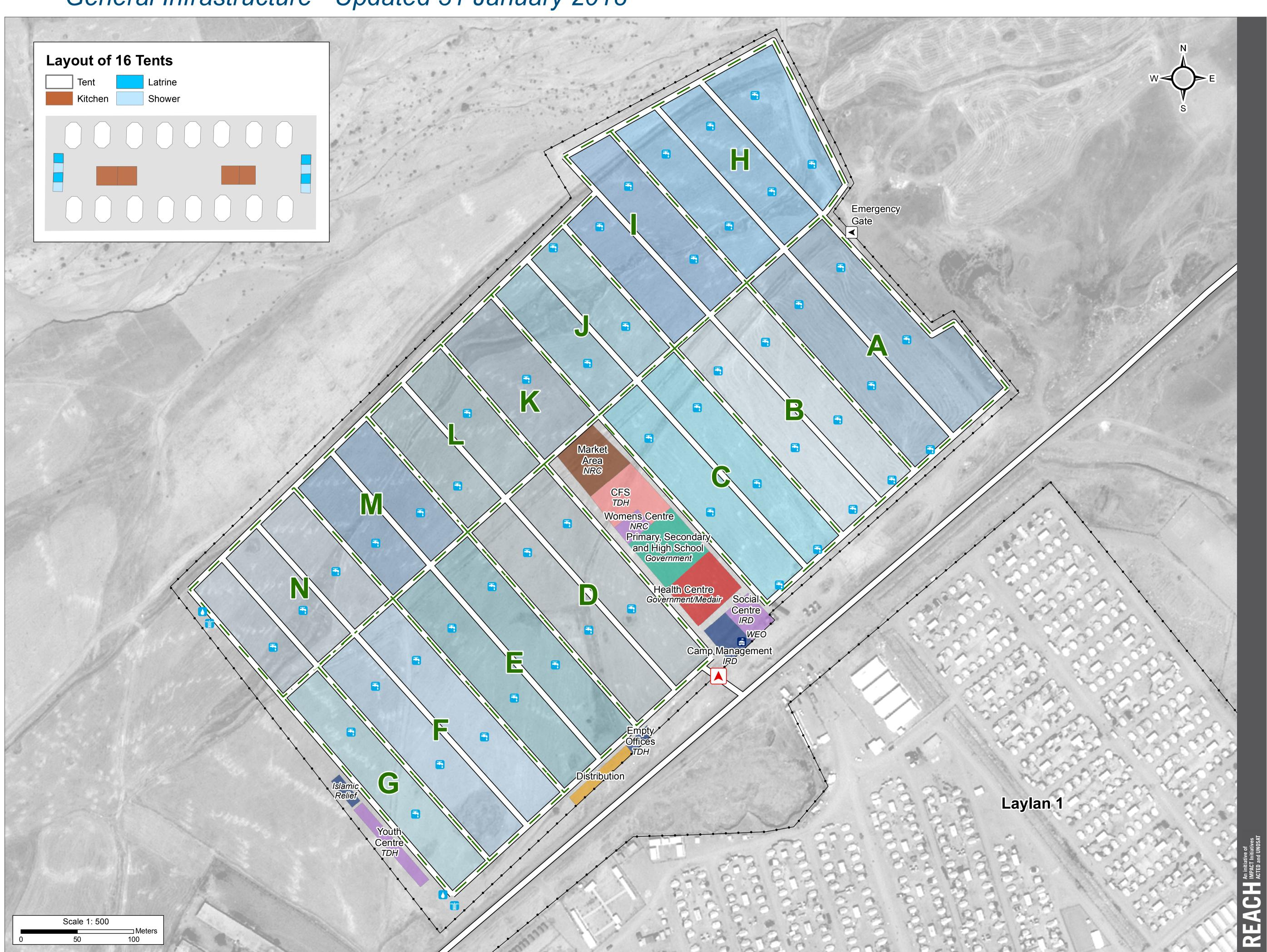
Projection: WGS 1984 UTM Zone 38N Contact : iraq@reach-initiative.org File: IRQ_MAP_IDP_Laylan2_01Feb2018

Note: Data, designations and boundaries contained on this map are not warranted to be error-free and do not imply acceptance by the REACH partners, associates or donors mentioned on this map.





IRAQ - Kirkuk Governorate - Laylan 2 Camp *General Infrastructure - Updated 31 January 2018*



For Humanitarian Purposes Only Production date : 01 February 2018