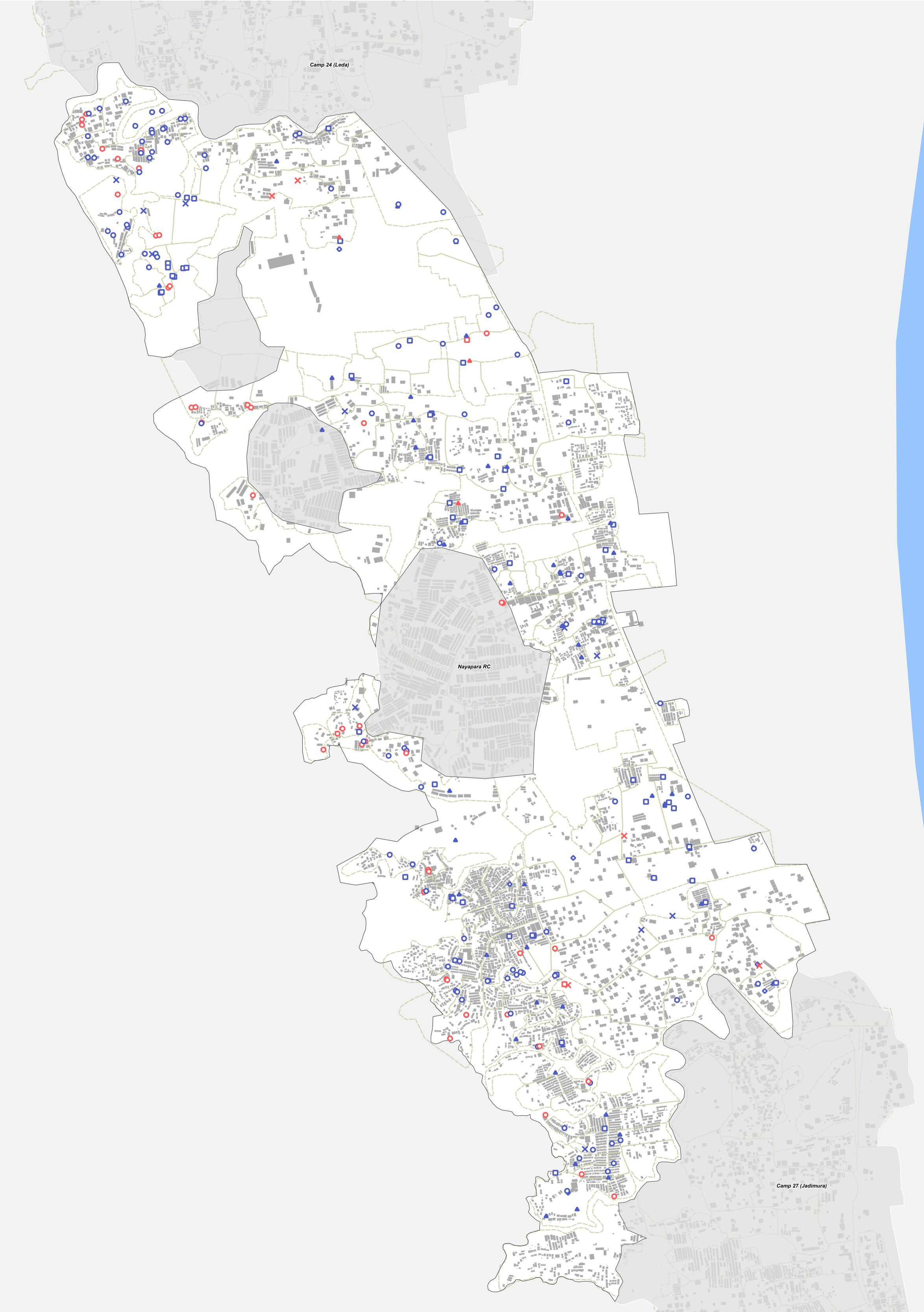
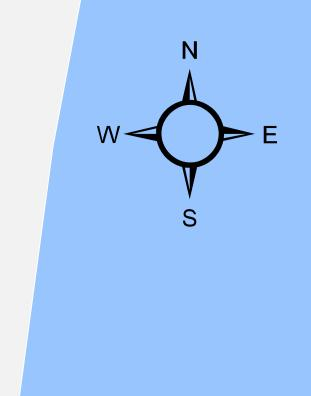
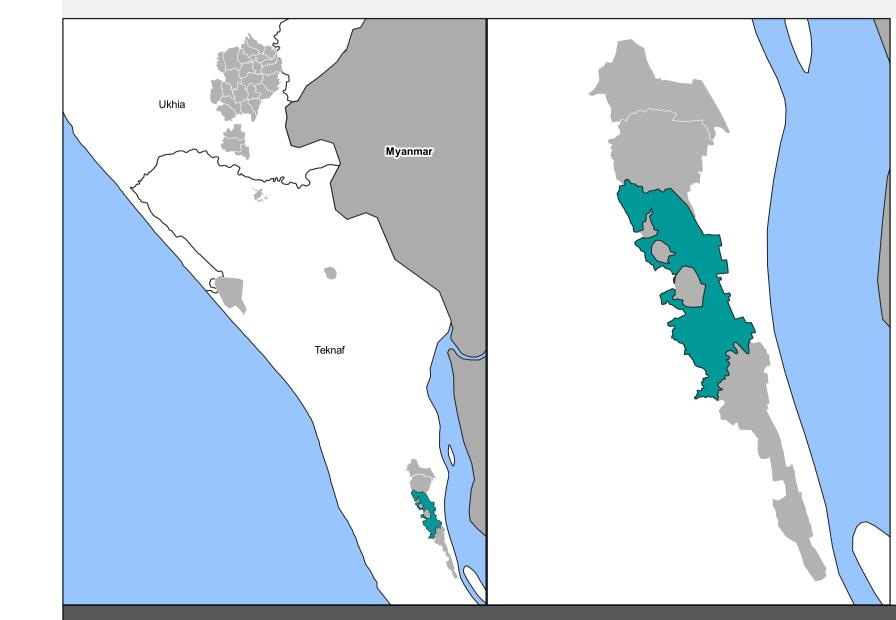


For Humanitarian Purposes Only Production date:01.11.2018









FunctioningTubewells

- Tapstand
- Water Tank
- Protected / Spring
- Unimproved Water Sources
- Non Functioning
 - Tubewell
 - Tapstand
 - Water Tank
- × Unimproved Water Sources
- Data Sources: Camp Infrastructure - REACH Shelter Footprints - OSM Camp / Majhee / Admin Boundaries - ISCG / IOM / OCHA
- Coordinate System: WGS 1984 UTM Zone 46N Projection: Transverse Mercator Contact: reach.mapping@impact-initiatives.org

Boundaries

Camps

Shelters

Mahjee blocks

Note: Data, designations and boundaries contained on this map are not warranted to be error-free and do not imply acceptance by the REACH partners, associated, donors mentioned on this map.





