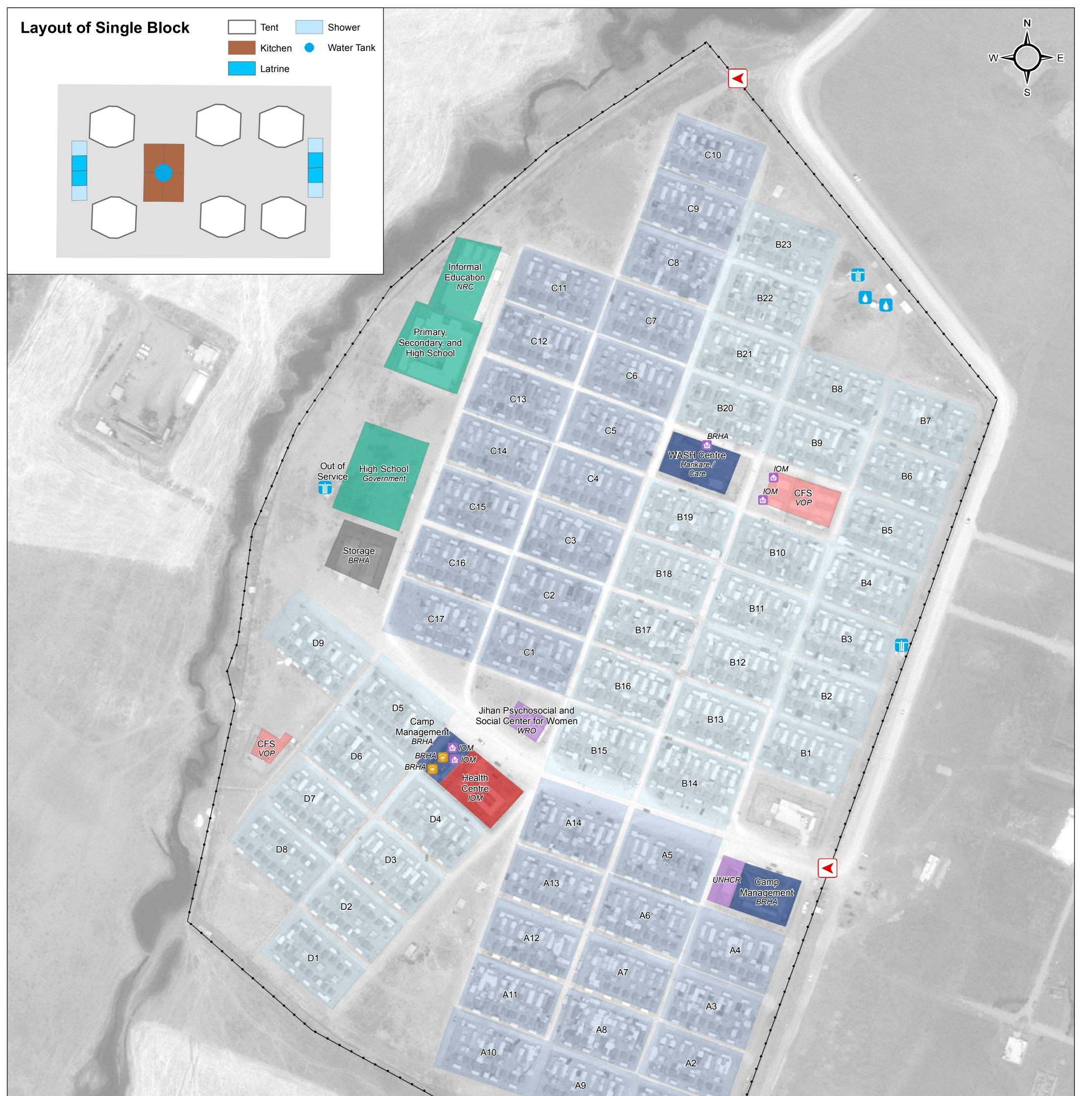



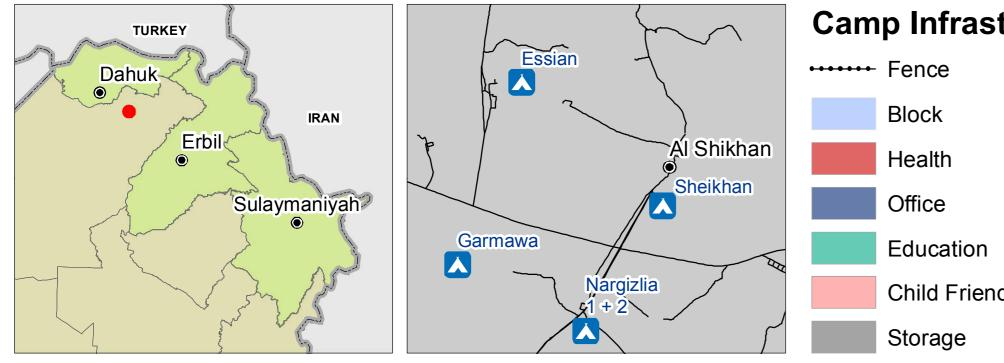
IRAQ - Sheikhan Camp

For Humanitarian Purposes Only Production date : 28 May 2017

General Infrastructure - Updated 28 May 2017







| Infrastructure | | | GPS Coordinates of Camp Location: |
|---------------------|----------|------------------|--|
| ence | | Community Centre | Longitude: 43° 20' 36.643" E (43.34351) Latitude: 36° 40' 26.758" N (36.6741) |
| ock | | Entrance | |
| ealth | * | Distribution | |
| ffice ducation | | Community Centre | |
| hild Friendly Space | T | Borehole (3) | |
| orage | | Water Tank (2) | |

Thematic Data: 28/05/2017 - REACH Administrative boundaries: GADM

Satellite Imagery: WorldView-3 from 26/06/2016 Copyright: DigitalGlobe, Inc Source: US Department of State, Humanitarian Information Unit, NextView License

Projection: WGS 1984 UTM Zone 38N Contact : iraq@reach-initiative.org

Note: Data, designations and boundaries contained on this map are not warranted to be error-free and do not imply acceptance by the REACH partners, associated, donors mentioned on this map.

