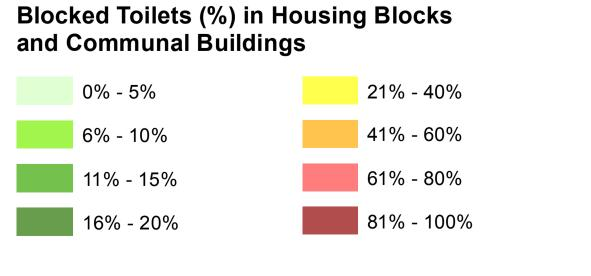


For Humanitarian Purposes Only Production date : 13 June 2016

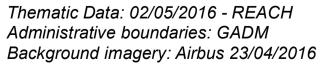
WASH Facilities - Blocked Toilets - May 2016











Projection: WGS 1984 UTM Zone 38N

Contact : iraq@reach-initiative.org File: IRQ\_Map\_IDP\_Ashti\_BlockedToilets\_13June2016



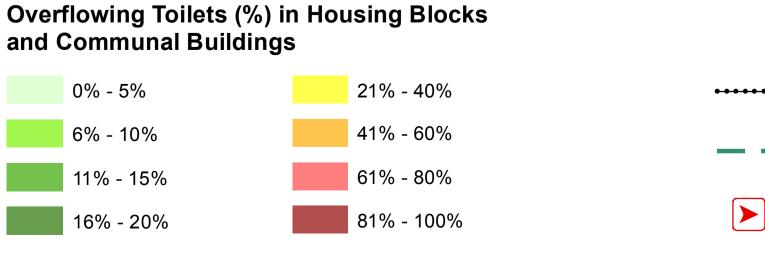


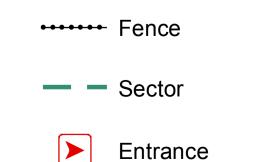
WASH Facilities - Overflowing Toilets - May 2016











*Thematic Data: 02/05/2016 - REACH Administrative boundaries: GADM Background imagery: Airbus 23/04/2016* 

Projection: WGS 1984 UTM Zone 38N

Contact : iraq@reach-initiative.org File: IRQ\_Map\_IDP\_Ashti\_OverflowingToilets\_13June2016





For Humanitarian Purposes Only Production date : 13 June 2016

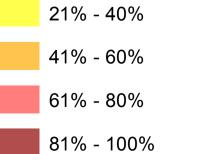
WASH Facilities - Non-functioning Showers - May 2016

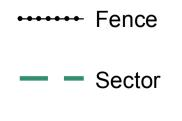




### Non-functioning Showers (%) in Housing Blocks and Communal Buildings









*Thematic Data: 02/05/2016 - REACH Administrative boundaries: GADM Background imagery: Airbus 23/04/2016* 

Projection: WGS 1984 UTM Zone 38N

#### Contact : iraq@reach-initiative.org File: IRQ\_Map\_IDP\_Ashti\_NonFunctioningShowers\_13June2016

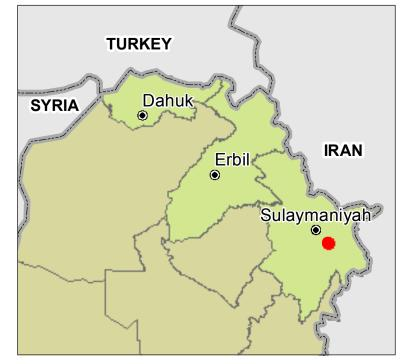


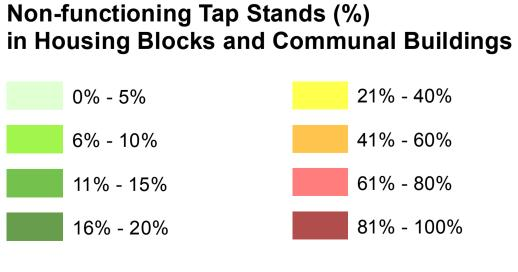


For Humanitarian Purposes Only Production date : 13 June 2016

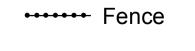
# WASH Facilities - Non-functioning Tap Stands - May 2016













*Thematic Data: 02/05/2016 - REACH Administrative boundaries: GADM Background imagery: Airbus 23/04/2016* 

Projection: WGS 1984 UTM Zone 38N

Contact : iraq@reach-initiative.org File: IRQ\_Map\_IDP\_Ashti\_NonFunctioningTaps\_13June2016

