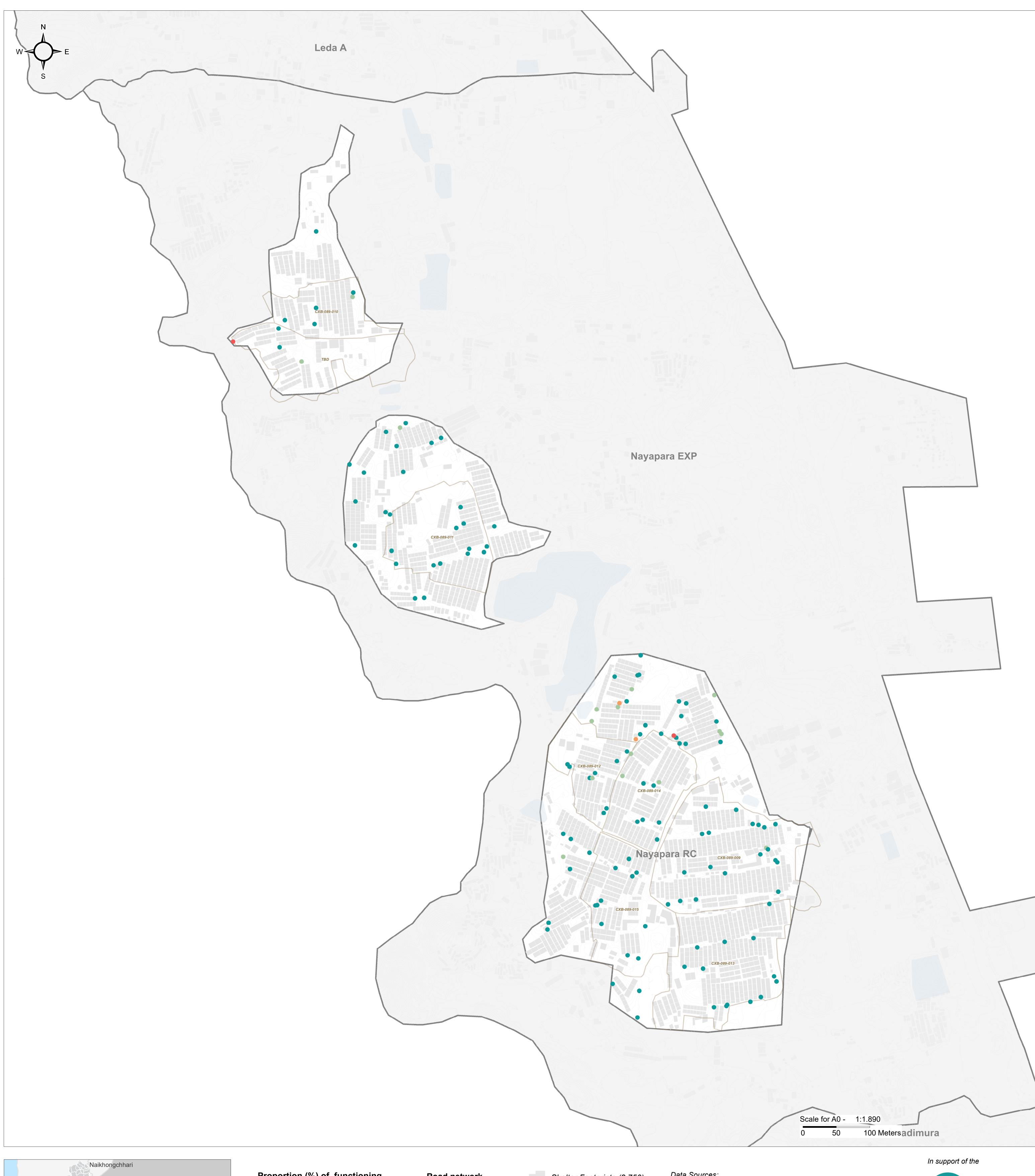
## Inter Sector Coordination BANGLADESH - Rohingya Refugee Crisis - Cox's Bazar District Nayapara RC - Functioning latrines, by latrine block

For Humanitarian Purposes Only **Production date: 28 May 2018** 

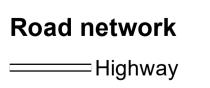




## Proportion (%) of functioning latrines in each block

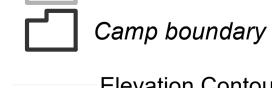
- 0 24% (2)
- 25 49% (2)
- 50 74% (16)
- 75 100% (115)

Note: Each point represents one block of latrines



Military Road /
Vehicle Road





**Elevation Contours** River; Water Body

## Data Sources:

Camp Infrastructure - REACH (22 April to 10 May) Shelter Footprints - REACH / UNOSAT (April) Roads / Footpaths - ISCG / OSM / REACH Camp / Majhee / Admin Boundaries - ISCG / IOM / OCHA

Coordinate System: WGS 1984 UTM Zone 46N Projection: Transverse Mercator Contact: reach.mapping@impact-initiatives.org

Note: Data, designations and boundaries contained on this map are not warranted to be error-free and do not imply acceptance by the REACH partners, associates, donors mentioned on this map.

\* Reach data can be found on:













