WASH Site Profile - Camp 16 (Potibonia)

Ukhia, Cox's Bazar, Bangladesh (August 2018) GPS Coordinates: 92.1495, 21.1564



Summary

This profile provides an overview of water, sanitation and hygiene (WASH) infrastructure within Camp 16 (Pótibonia) in Ukhia, Cox's Bazar. Primary data for this round was collected from 29th July to 29th August 2018.1 Findings should be considered indicative only. Full camp dataset is available on HDX.

WASH Sector

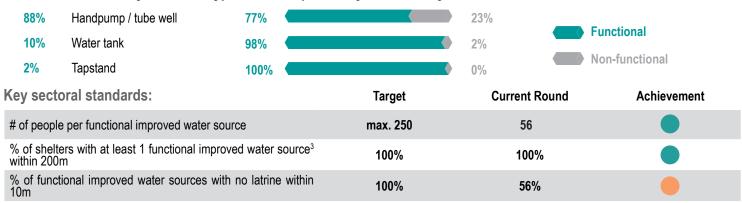
Cox's Bazar

Site Overview **Key WASH Infrastructure** # of individuals: 21,578 # of latrines: 845 (% functional and safe²): # of households: 4,826 (89%) # of improved water sources:3 483 # of shelters: 5.017 (% functional): (80%) # of individuals 767 # of washrooms: per shelter: 4



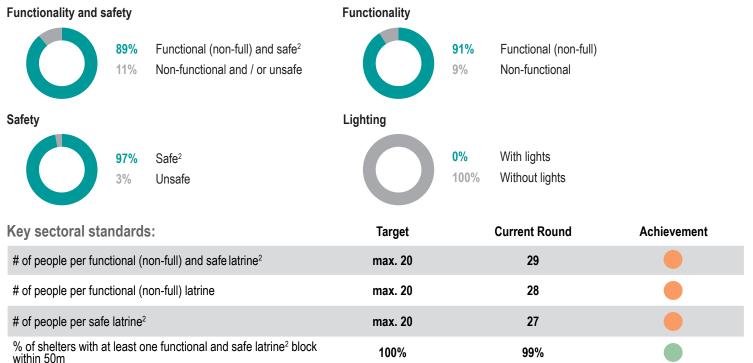
Water Access

Three most commonly identified types of water points, by functionality:



Sanitation

Latrine characteristics:



Targets based on long term WASH Sector Standards / Indicators for the Rohingya response, Sphere Minimum Standards as well as Department of Public Health and Environment (DPHE) Minimum Standards.
Minimum standard/indicator reached,
75%-99% minimum standard/indicator reached,
50-74% minimum standard/ indicator reached, Less than 50% of minimum standard/indicator reached.

1. REACH enumerators conducted a full sweep of all sites and camps (as per boundaries defined by ISCG) and used an Open Data Kit (ODK) form to log all key infrastructure observed during this sweep, with further

details to be logged for WASH infrastructure.

Safe refers to fully covered latrines (i.e. a latrine with four walls, a roof and a lockable door).
 This includes handpumps / tube wells, tapstands and water tanks.



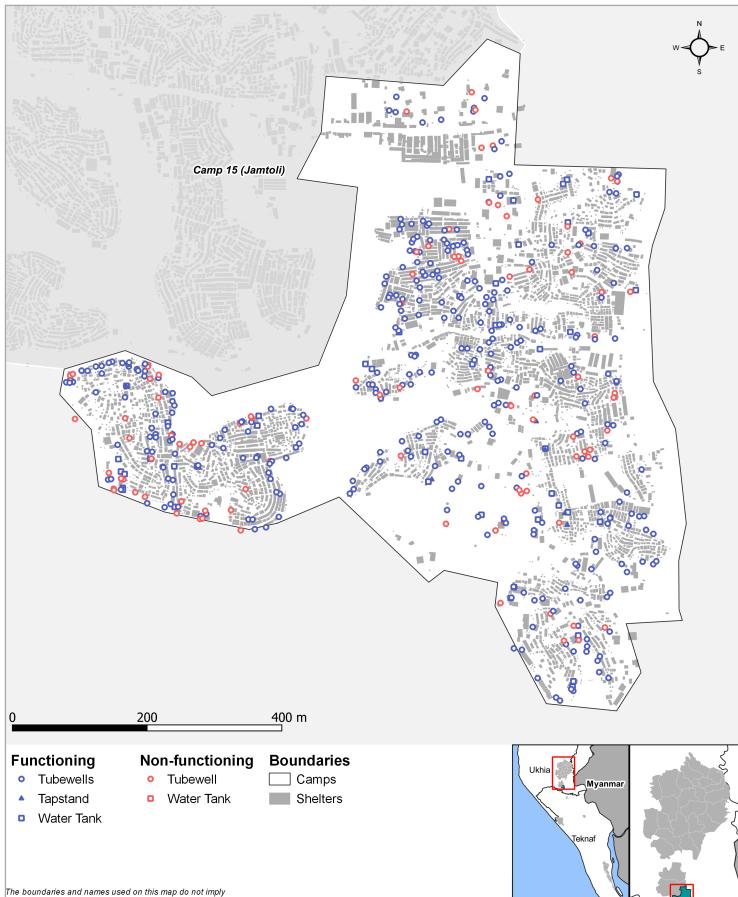


WASH Site Profile - Camp 16 (Potibonia) Ukhia, Cox's Bazar, Bangladesh (August 2018) GPS Coordinates: 92.1495, 21.1564



Water Access

WASH Sector Cox's Bazar



official endorsement or acceptance by the United Nations



For more information, please contact REACH: bangladesh@reach-initiative.org

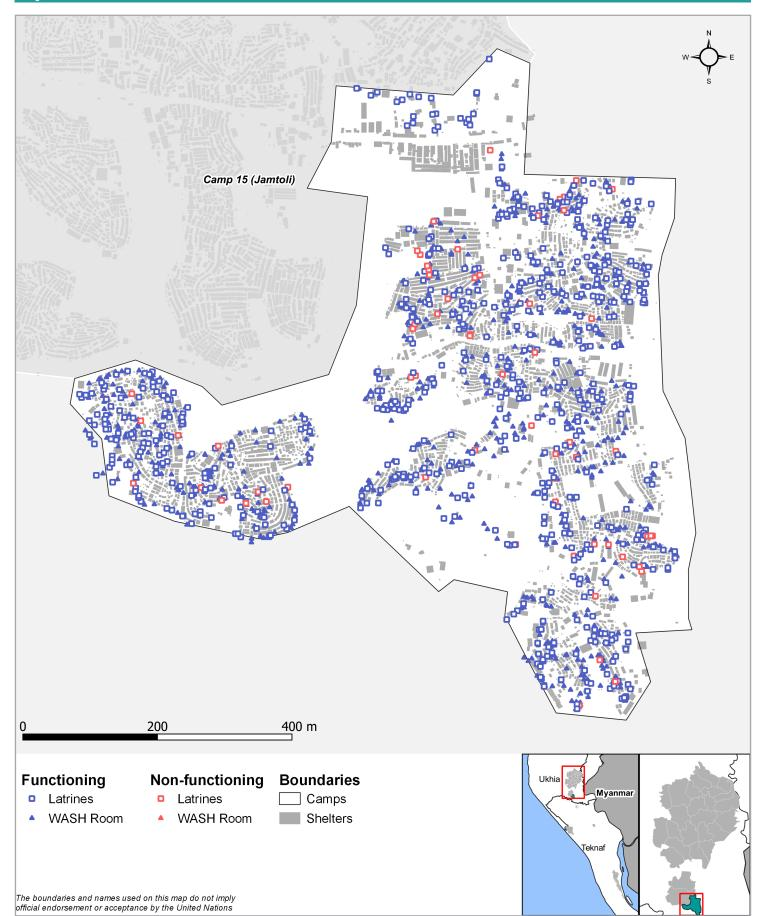
2

WASH Site Profile - Camp 16 (Potibonia) Ukhia, Cox's Bazar, Bangladesh (August 2018) GPS Coordinates: 92.1495, 21.1564



Sanitation

WASH Sector Cox's Bazar





For more information, please contact REACH: bangladesh@reach-initiative.org