# WASH Site Profile - Camp 12

Ukhia, Cox's Bazar, Bangladesh (July 2018) GPS Coordinates: 21.1798, 92.1518



This profile provides an overview of water, sanitation and hygiene (WASH) infrastructure within Camp 12 in Ukhia, Cox's Bazar. Primary data for this round was collected from 29th May to 22nd July 2018.1 Findings should be considered indicative only. Full camp dataset is available on HDX.

WASH Sector

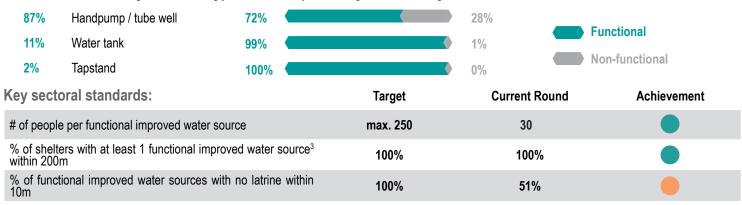
Cox's Bazar

Location Map

Site Overview		Key WASH Infrastructure		l
# of individuals:	21,922	# of latrines:	1,205	
# of households:	4,855	(% functional and safe <sup>2</sup> ):	(80%)	
# of shelters:	4,953	# of improved water sources: <sup>3</sup> (% functional):	981 (75%)	
<pre># of individuals per shelter:</pre>	4.4	# of washrooms:	762	

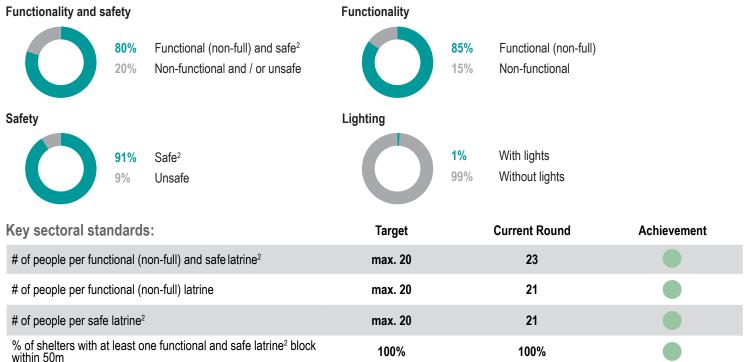
# Water Access

Three most commonly identified types of water points, by functionality:



Sanitation

#### Latrine characteristics:



Targets based on long term WASH Sector Standards / Indicators for the Rohingya response, Sphere Minimum Standards as well as Department of Public Health and Environment (DPHE) Minimum Standards. 
Minimum standard/indicator reached, 
75%-99% minimum standard/indicator reached, 
50-74% minimum standard/ indicator reached, Less than 50% of minimum standard/indicator reached.

1. REACH enumerators conducted a full sweep of all sites and camps (as per boundaries defined by ISCG) and used an Open Data Kit (ODK) form to log all key infrastructure observed during this sweep, with further

details to be logged for WASH infrastructure.

Safe refers to fully covered latrines (i.e. a latrine with four walls, a roof and a lockable door).
 This includes handpumps / tube wells, tapstands and water tanks.





For more information, please contact REACH: bangladesh@reach-initiative.org



# WASH Site Profile - Camp 12

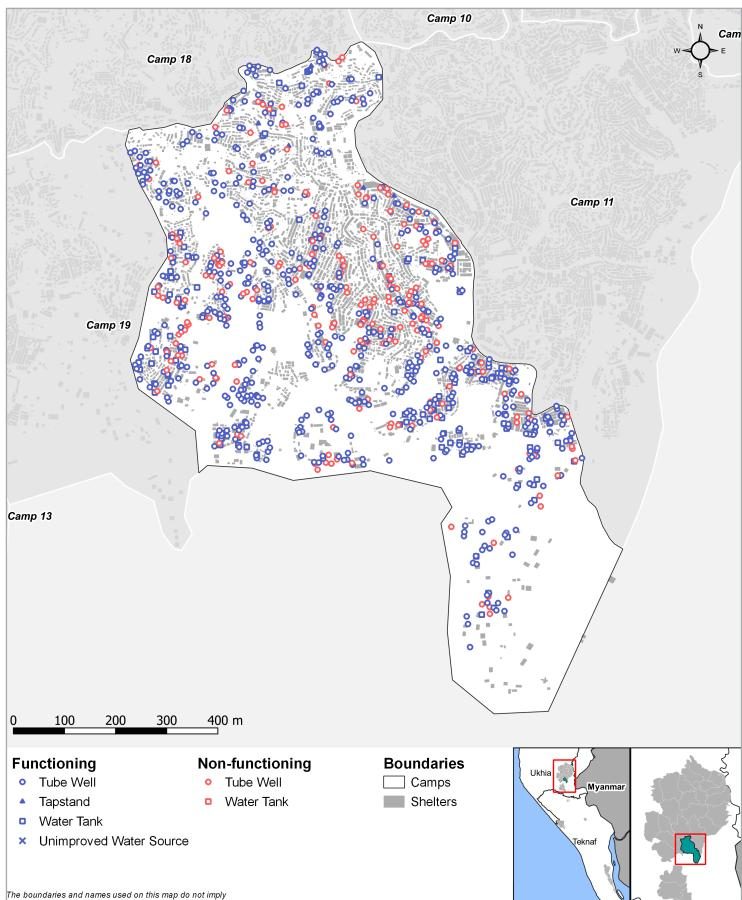
Ukhia, Cox's Bazar, Bangladesh (July 2018) GPS Coordinates: 21.1798, 92.1518

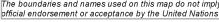


## Water Access

**WASH** Sector

**Cox's Bazar** 







For more information, please contact REACH: bangladesh@reach-initiative.org

2

# WASH Site Profile - Camp 12

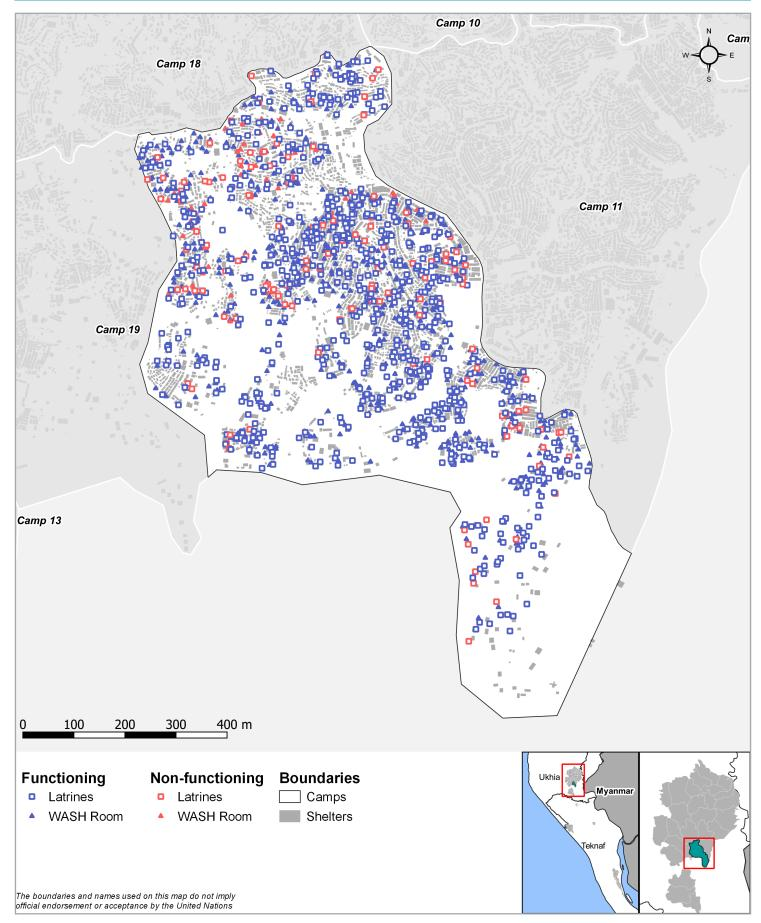
Ukhia, Cox's Bazar, Bangladesh (July 2018) GPS Coordinates: 21.1798, 92.1518



### Sanitation

**WASH** Sector

**Cox's Bazar** 





R N For more information, please contact REACH: bangladesh@reach-initiative.org

3