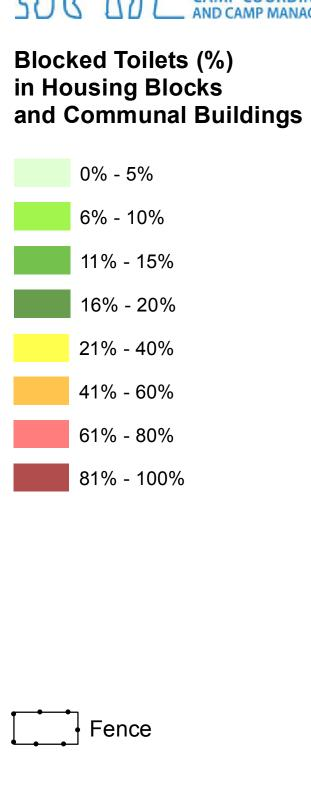
## IRAQ - Erbil Governorate - Debaga WASH Facilities - Blocked Toilets - May 2016

For Humanitarian Purposes Only Production date: 13 June 2016



Entranc

New Arrivals Area

Thematic Data: 25/04/2016 - REACH Administrative boundaries: GADM Background imagery: Airbus 28/05/2016 Projection: WGS 1984 UTM Zone 38N

Contact: iraq@reach-initiative.org File: IRQ\_Map\_IDP\_Debaga\_Blocked Toilets\_13June2016

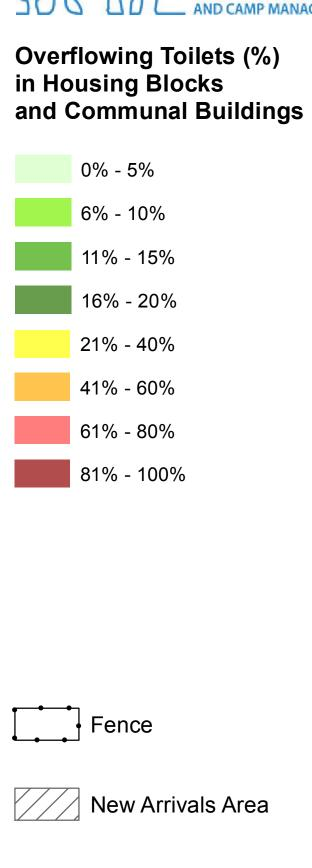
Note: Data, designations and boundaries contained on this map are not warranted to be error-free and do not imply acceptance by the REACH partners, associates or donors mentioned on this map.





## IRAQ - Erbil Governorate - Debaga WASH Facilities - Overflowing Toilets - May 2016

For Humanitarian Purposes Only Production date: 13 June 2016



Thematic Data: 25/04/2016 - REACH Administrative boundaries: GADM Background imagery: Airbus 28/05/2016 Projection: WGS 1984 UTM Zone 38N

Contact: iraq@reach-initiative.org File: IRQ\_Map\_IDP\_Debaga\_Overflowing Toilets\_13June2016

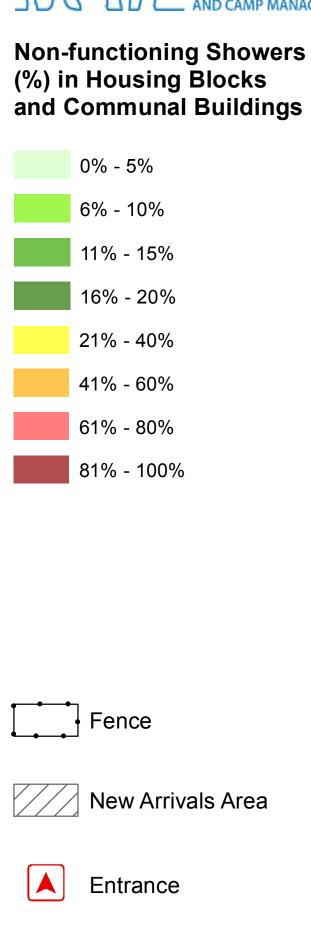
Note: Data, designations and boundaries contained on this map are not warranted to be error-free and do not imply acceptance by the REACH partners, associates or donors mentioned on this map.





## IRAQ - Erbil Governorate - Debaga WASH Facilities - Non-functioning Showers - May 2016

For Humanitarian Purposes Only Production date: 13 June 2016



Thematic Data: 25/04/2016 - REACH Administrative boundaries: GADM Background imagery: Airbus 28/05/2016 Projection: WGS 1984 UTM Zone 38N

Contact: iraq@reach-initiative.org File: IRQ\_Map\_IDP\_Debaga\_Non FunctioningShowers\_13June2016

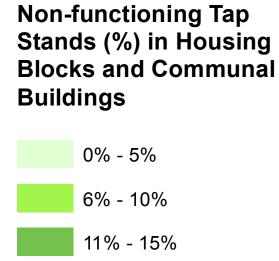
Note: Data, designations and boundaries contained on this map are not warranted to be error-free and do not imply acceptance by the REACH partners, associates or donors mentioned on this map.





## IRAQ - Erbil Governorate - Debaga WASH Facilities - Non-functioning Tap Stands - May 2016

For Humanitarian Purposes Only Production date: 13 June 2016



16% - 20%
21% - 40%
41% - 60%
61% - 80%
81% - 100%

Fence

New Arrivals Area

Entranc

Thematic Data: 25/04/2016 - REACH Administrative boundaries: GADM Background imagery: Airbus 28/05/2016 Projection: WGS 1984 UTM Zone 38N

Contact: iraq@reach-initiative.org File: IRQ\_Map\_IDP\_Debaga\_Non FunctioningTaps\_13June2016

Note: Data, designations and boundaries contained on this map are not warranted to be error-free and do not imply acceptance by the REACH partners, associates or donors mentioned on this map.



