





Global Damage Shelter Assessment Time of Maximum Damage

27th March 2012



Version 1











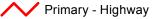


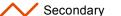
Working maps produced by REACH for humanitarian relief purposes only

Note: Data contained on this map does not represent the opinion of any government or political body

Legend

Roads



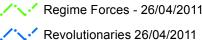




Front Lines







Category 4 only

Feb - April

April - June

June - Aug

Aug - Oct

Since Oct

Mantikas (Neighbourhoods)

Category 4 - Time of Damage

Data Sources:

High Resolution Imageries: Brega Image Acquisition Date - 16/08/2011 Ajdabiya Image Acquisition Date - 26/08/2011
Satellite Image copyright - DigitalGlobe 2011
Image Processing - UNITAR/UNOSAT

Low Resolution Imagery:
Image Sources - Microsoft BING
Front Lines - REACH Field Teams Shelters - REACH Field Teams

Robert Trigwell, ACTED Author:

Contact Information:
Map Ref: REACH.LIB.Date_of_Damage reach.tripoli@acted.org



