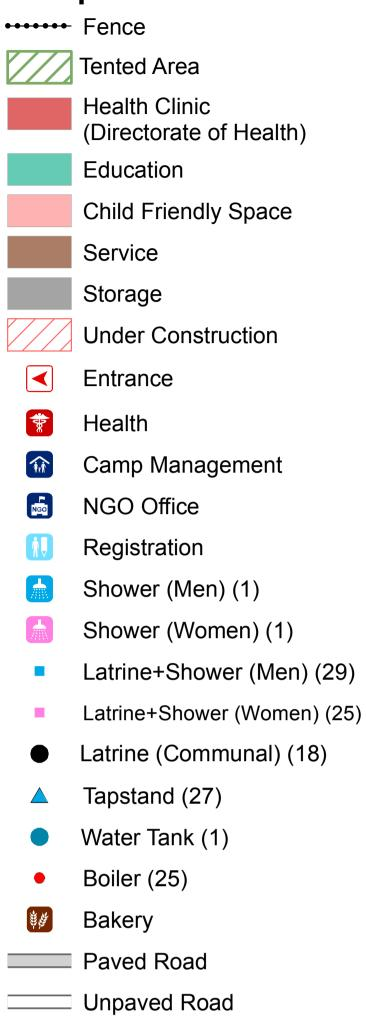
CAMP COORDINATION AND CAMP MANAGEMENT

Camp Infrastructure

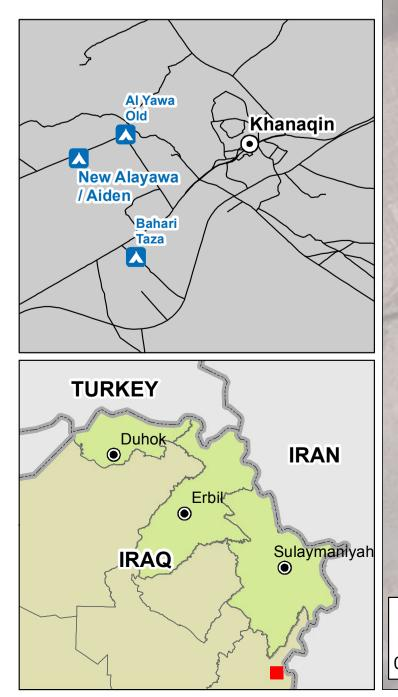


Thematic Data: 19/1/2015 - REACH Administrative boundaries: GADM Background imagery: ESRI Base Imagery

Projection: WGS 1984 UTM Zone 38N File:

IRQ_Map_IDP_AIYawaNew_Overview _20Jan2015 Contact : iraq@reach-initiative.org

Note: Data, designations and boundaries contained on this map are not warranted to be error-free and do not imply acceptance by the REACH partners, associates or donors mentioned on this map.



25

50

Tents

Scale: 1:2,000

100

IRAQ - Diyala Governorate - Aidn (Al Yawa New) *General Infrastructure - Updated 19 January 2015*



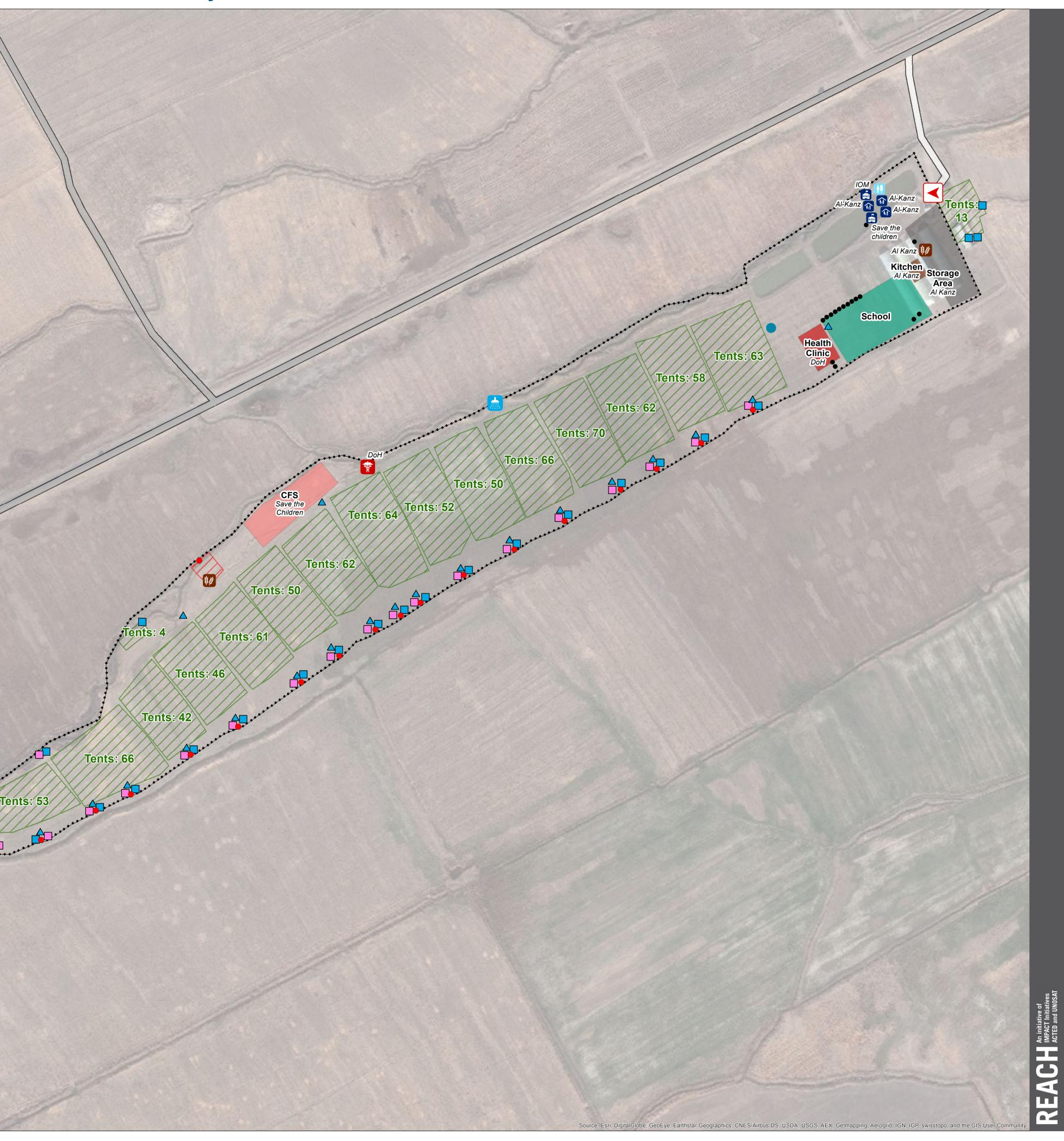
Total Number of Tents: 1141

GPS Coordinates of Camp Location: Longitude: 45° 19' 51.524" E (45.330848) Latitude: 34° 20' 40.927" N (34.344702)

☐ Meters

150

Tents: 56



For Humanitarian Purposes Only Production date: 20 January 2015